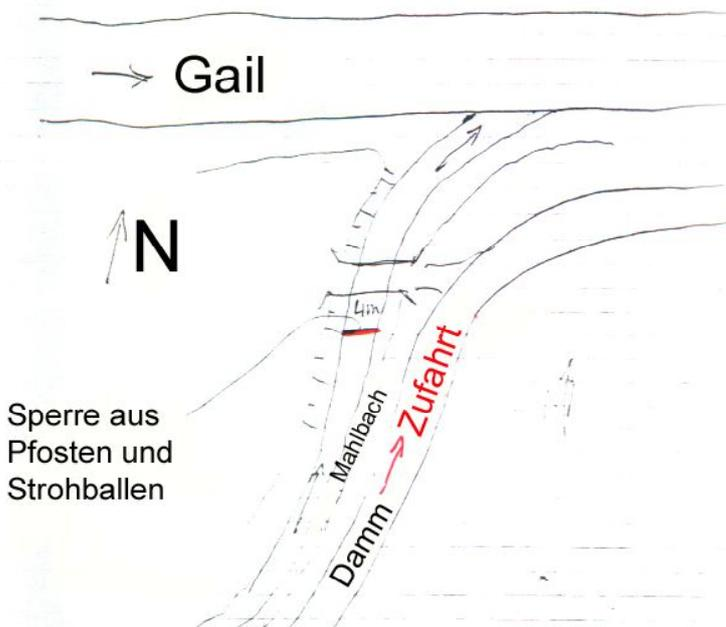
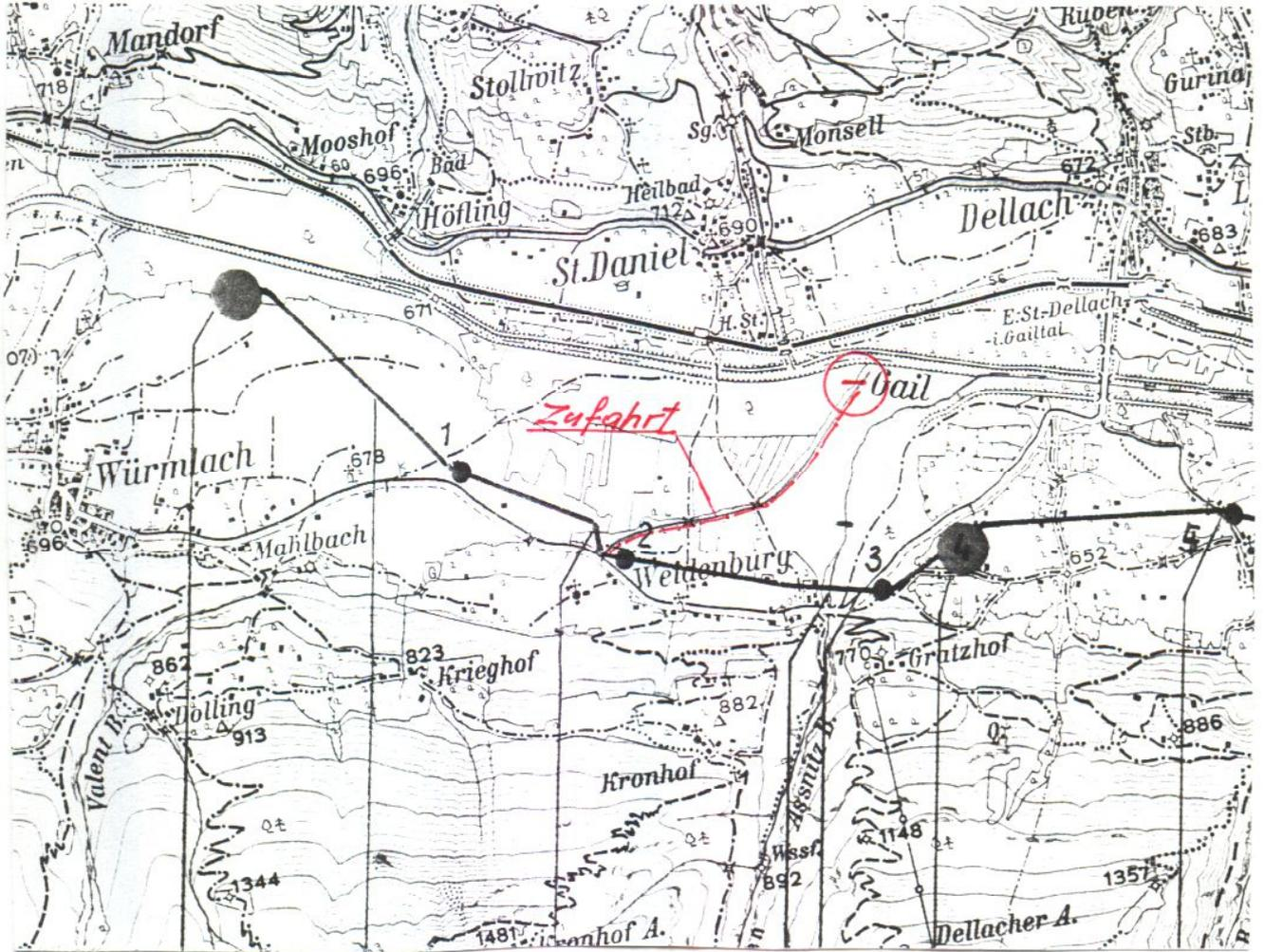


1/1

Ölsperre Mahlbach

TAZ - AWP km 1,9



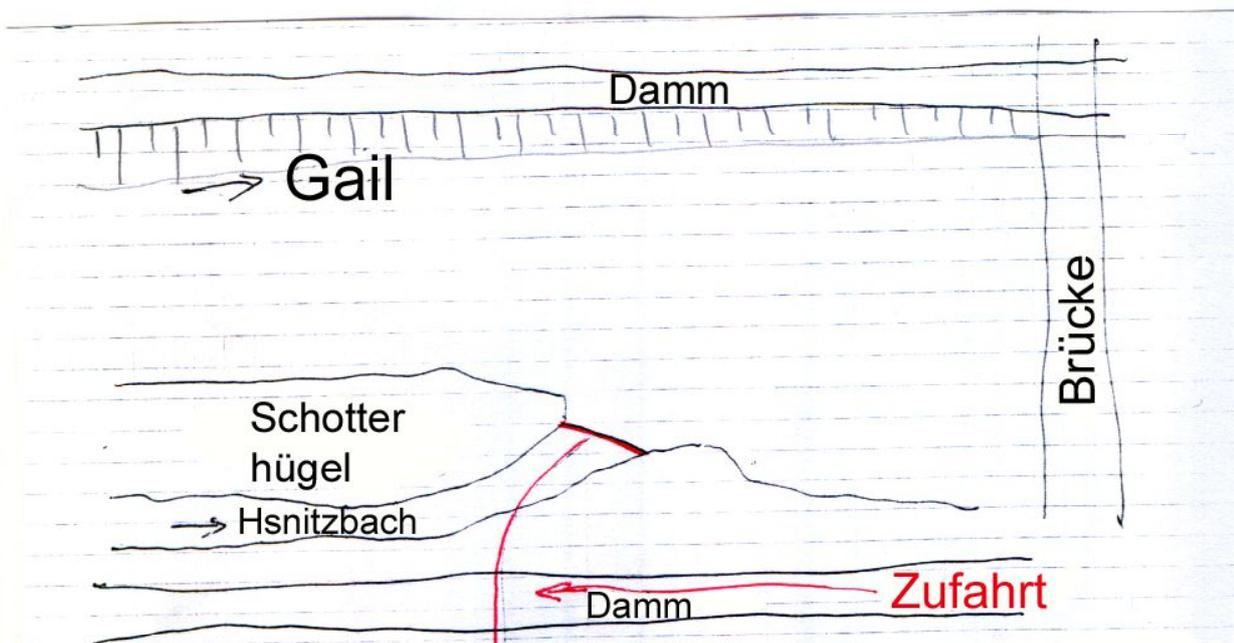
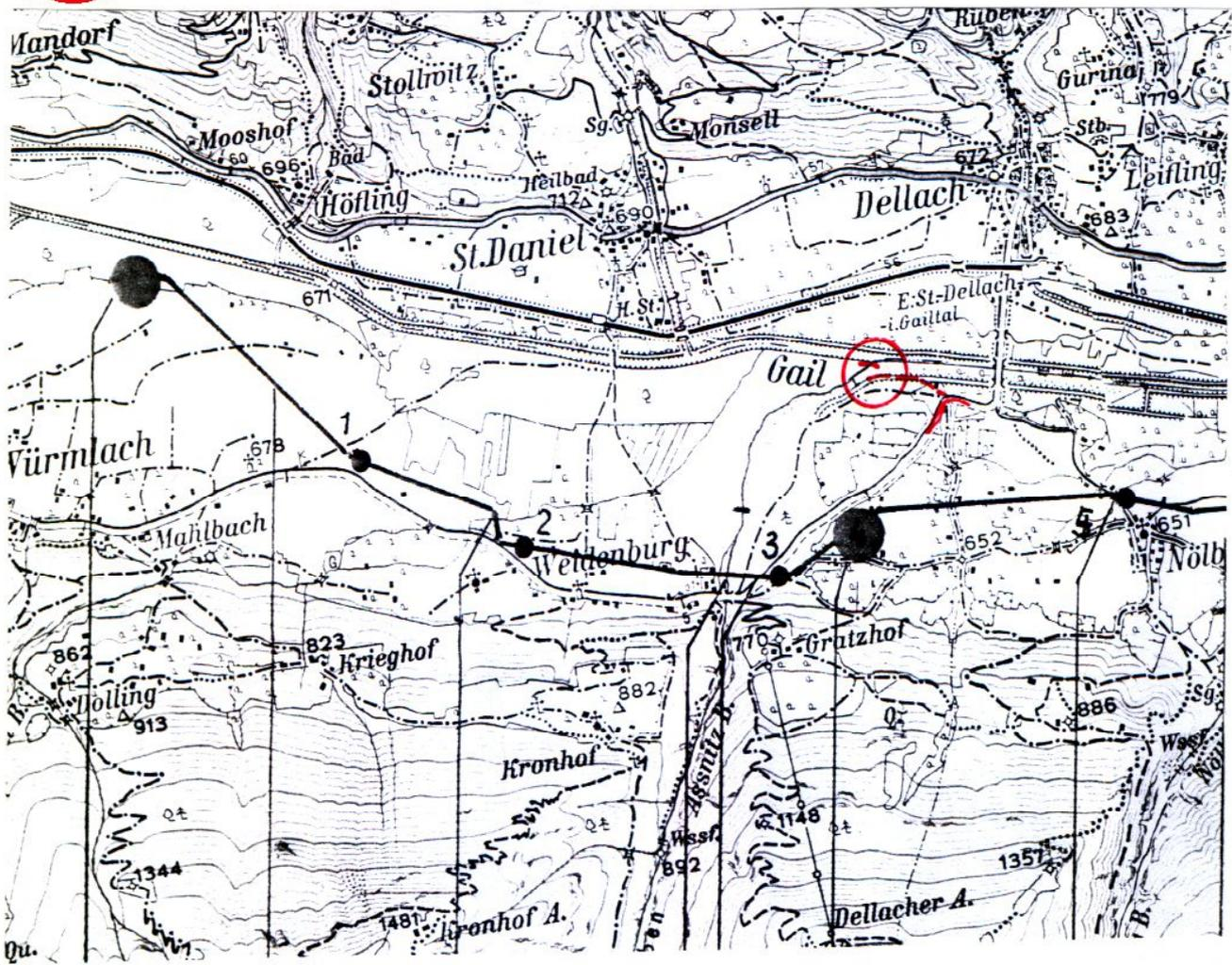
Ölsperre aus
Pfosten und
Strohballen
errichten.

Sperre aus
Pfosten und
Strohballen

1/2

Ölsperre Asnitzbach

AWP km 2,95 - 3,1

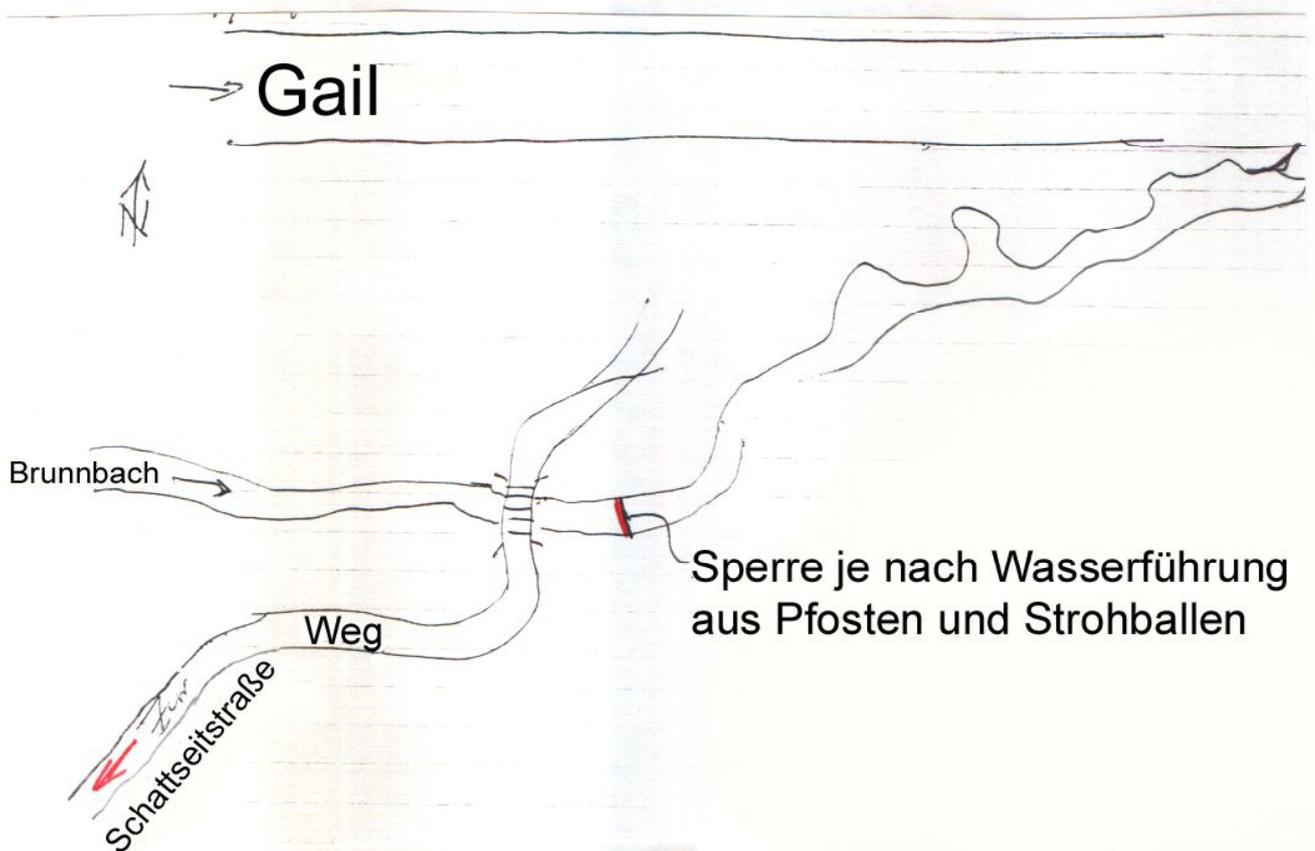
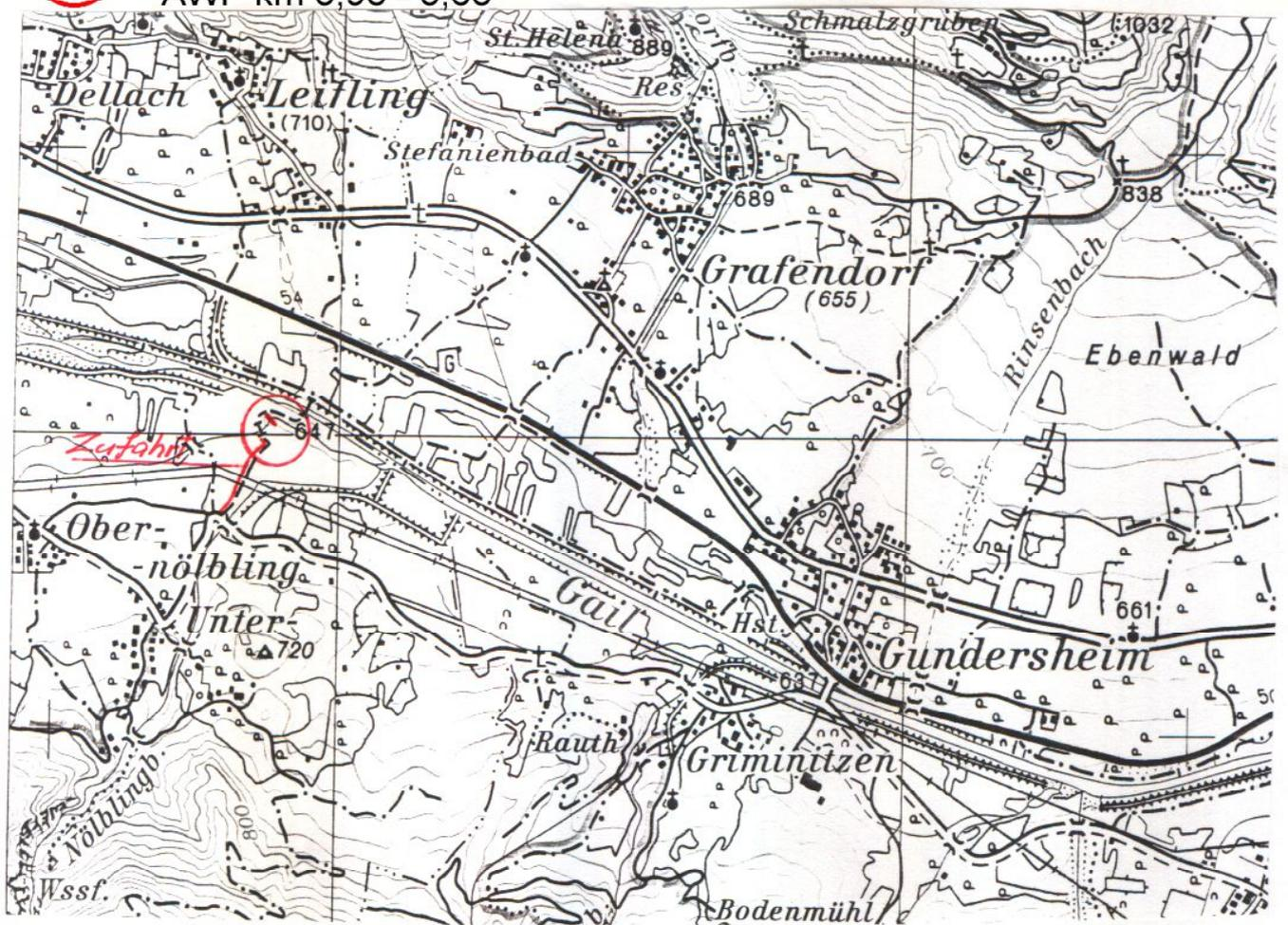


behelfsmäßige Sperre je nach Wasserführung
aus Pfosten und Strohballen

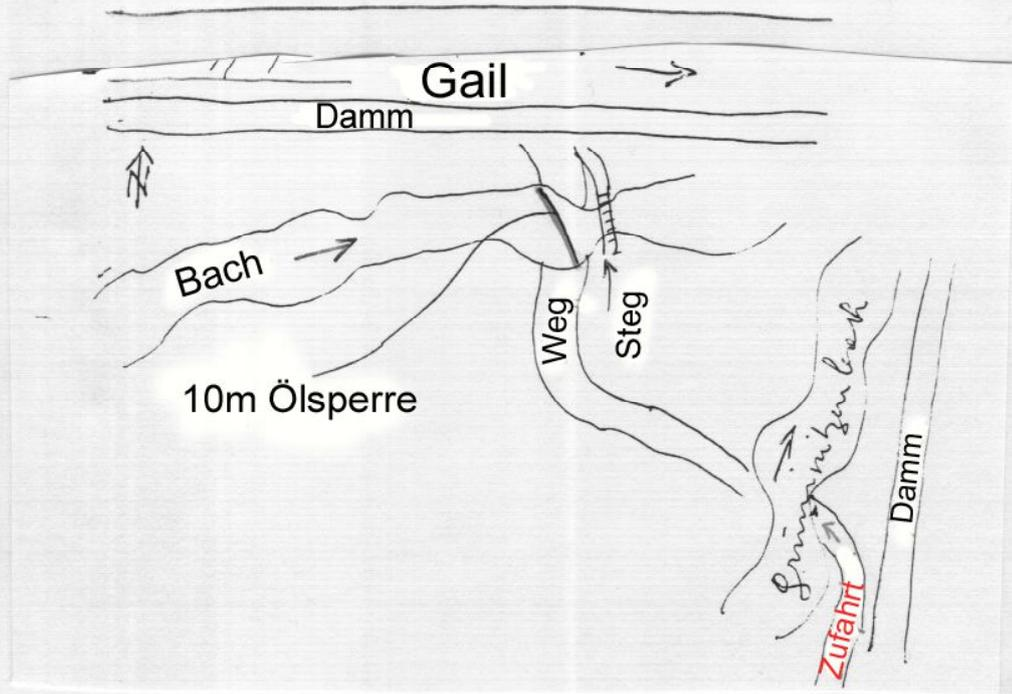
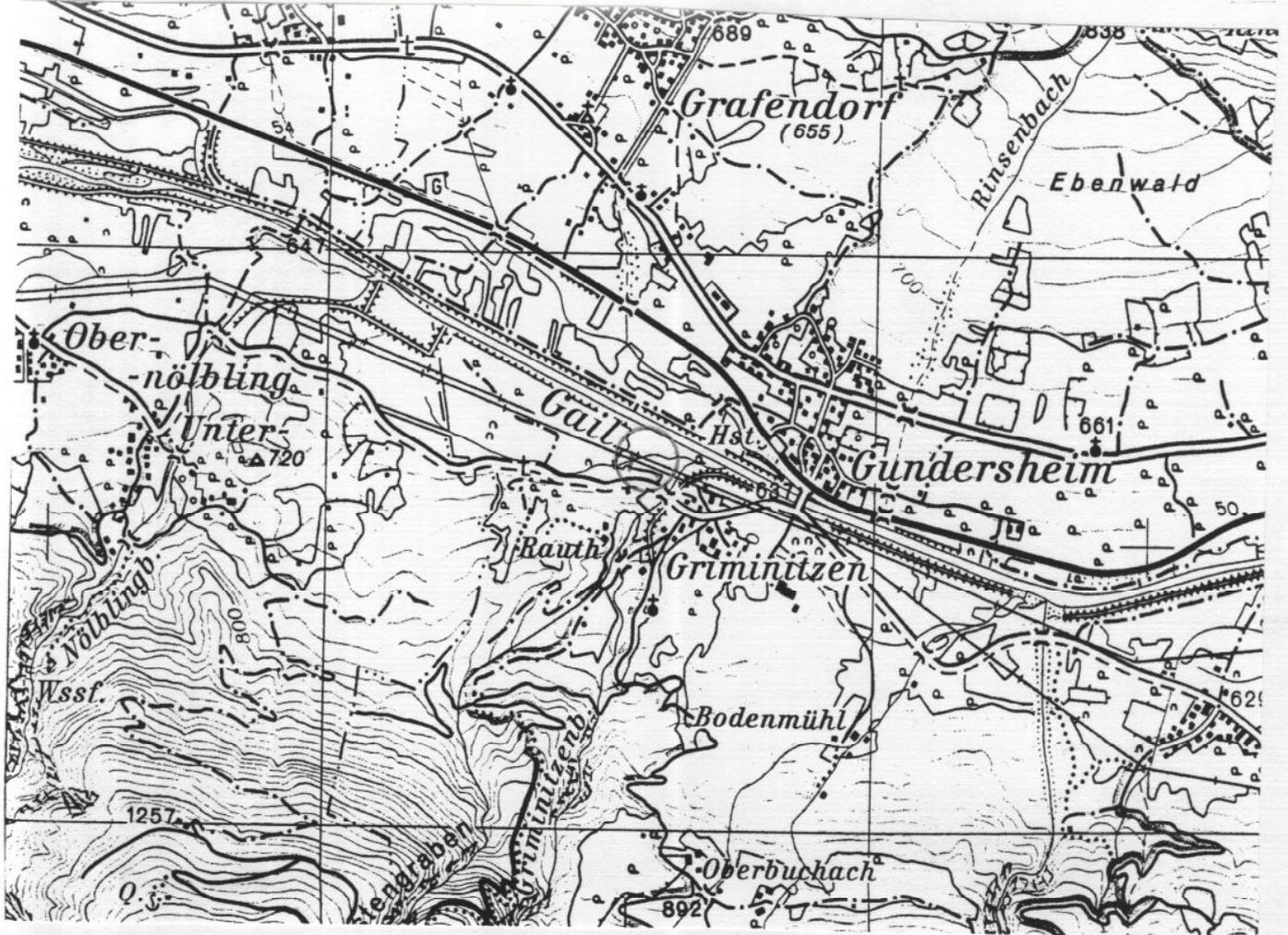
1/3

Ölsperre Brunnbach

AWP km 3,98 - 5,68



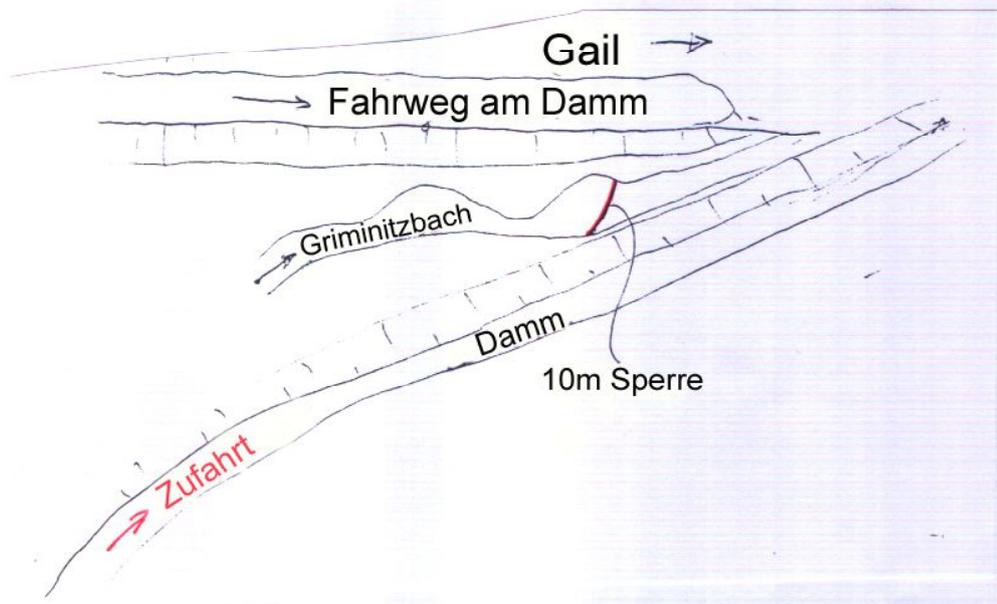
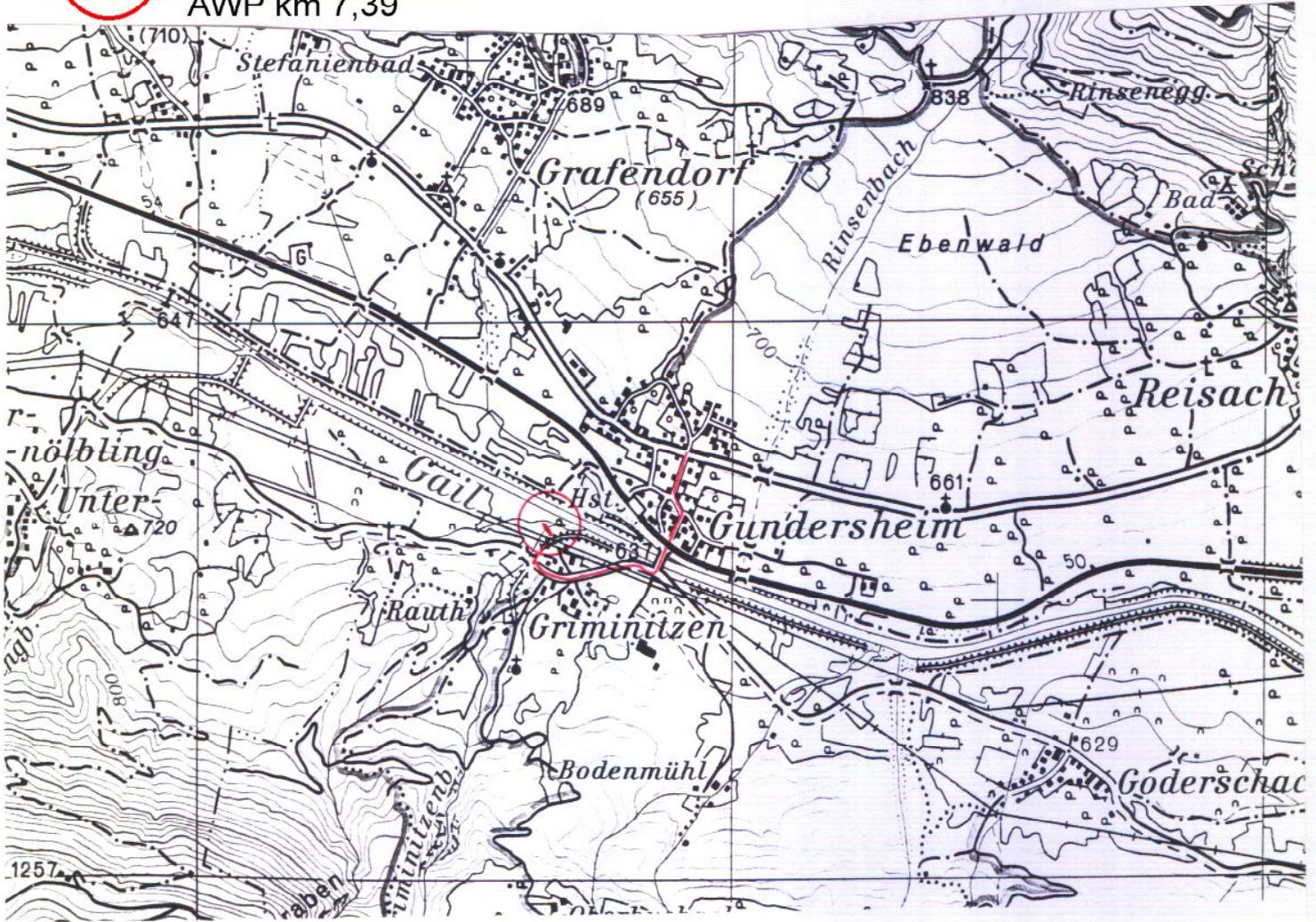
1/4 **Ölsperre Bach**
AWP km 6,3 - 7,390



1/5

Ölsperre Griminitzenbach

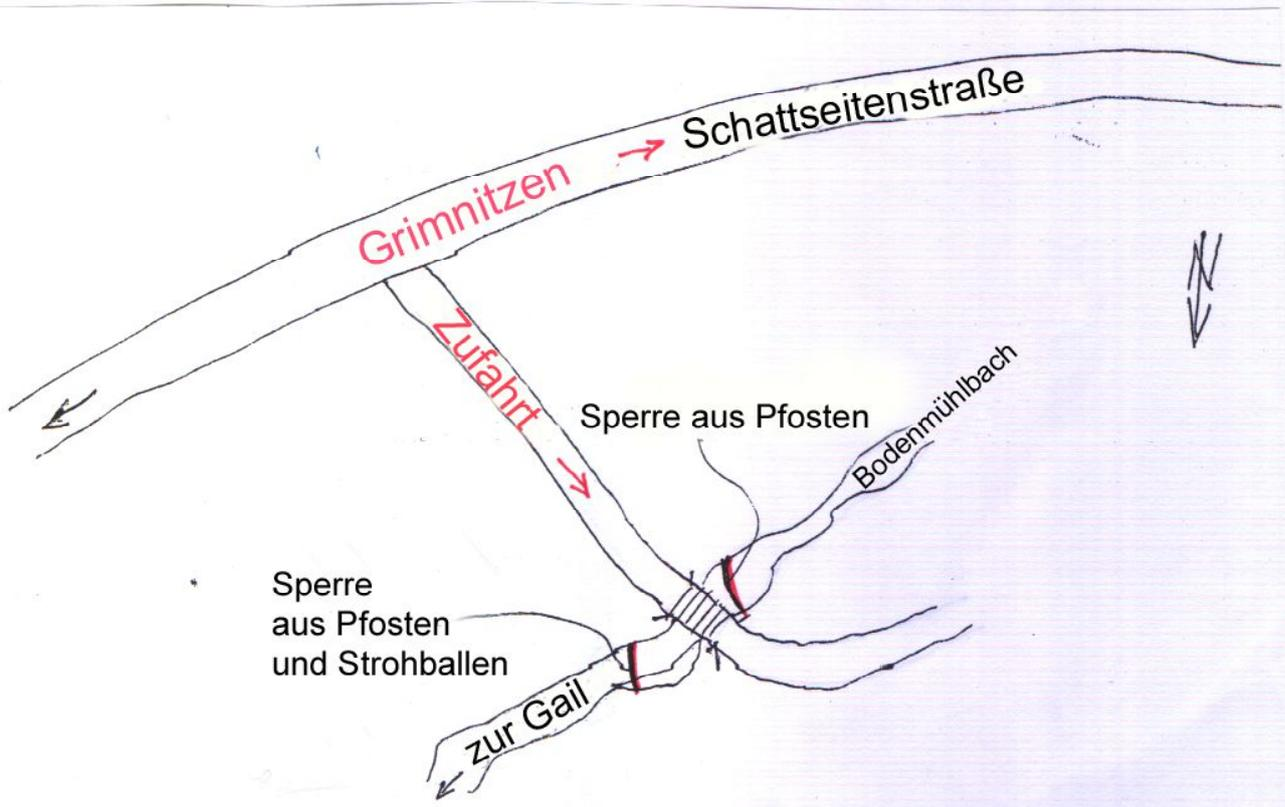
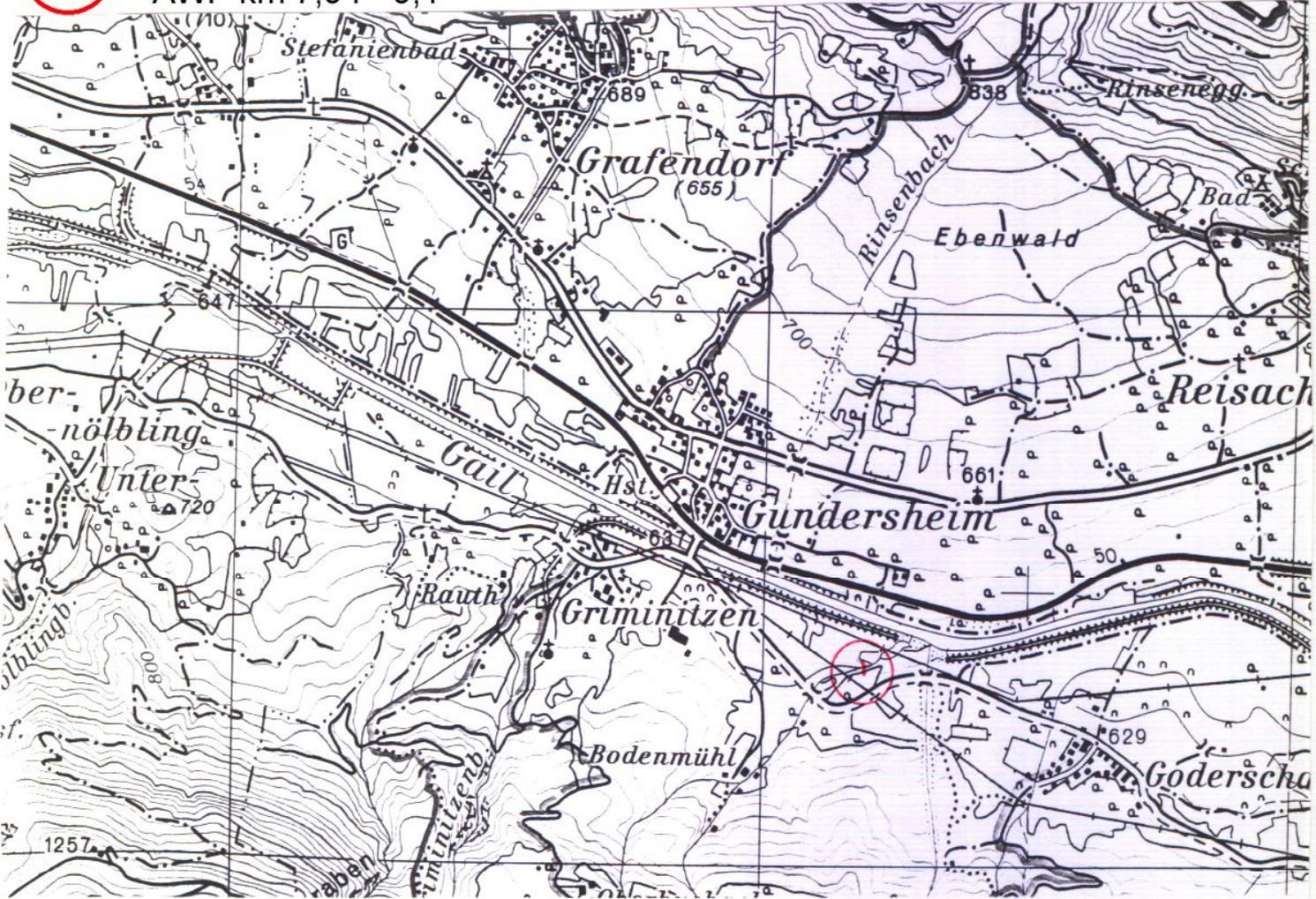
AWP km 7,39



1/6

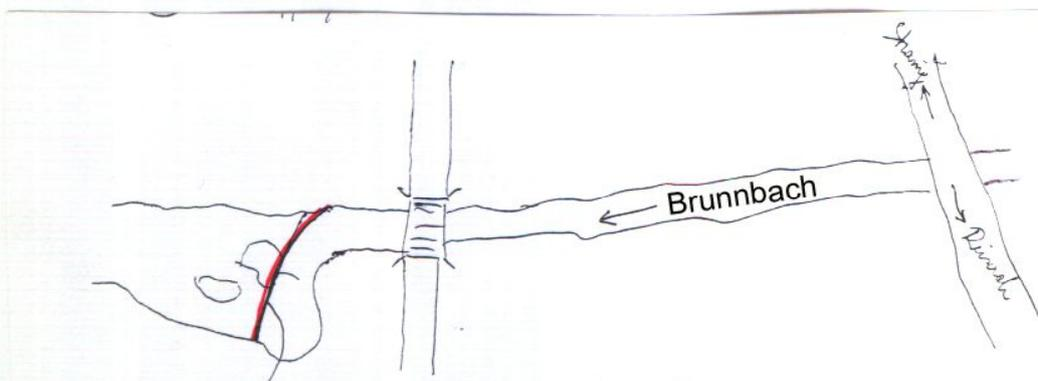
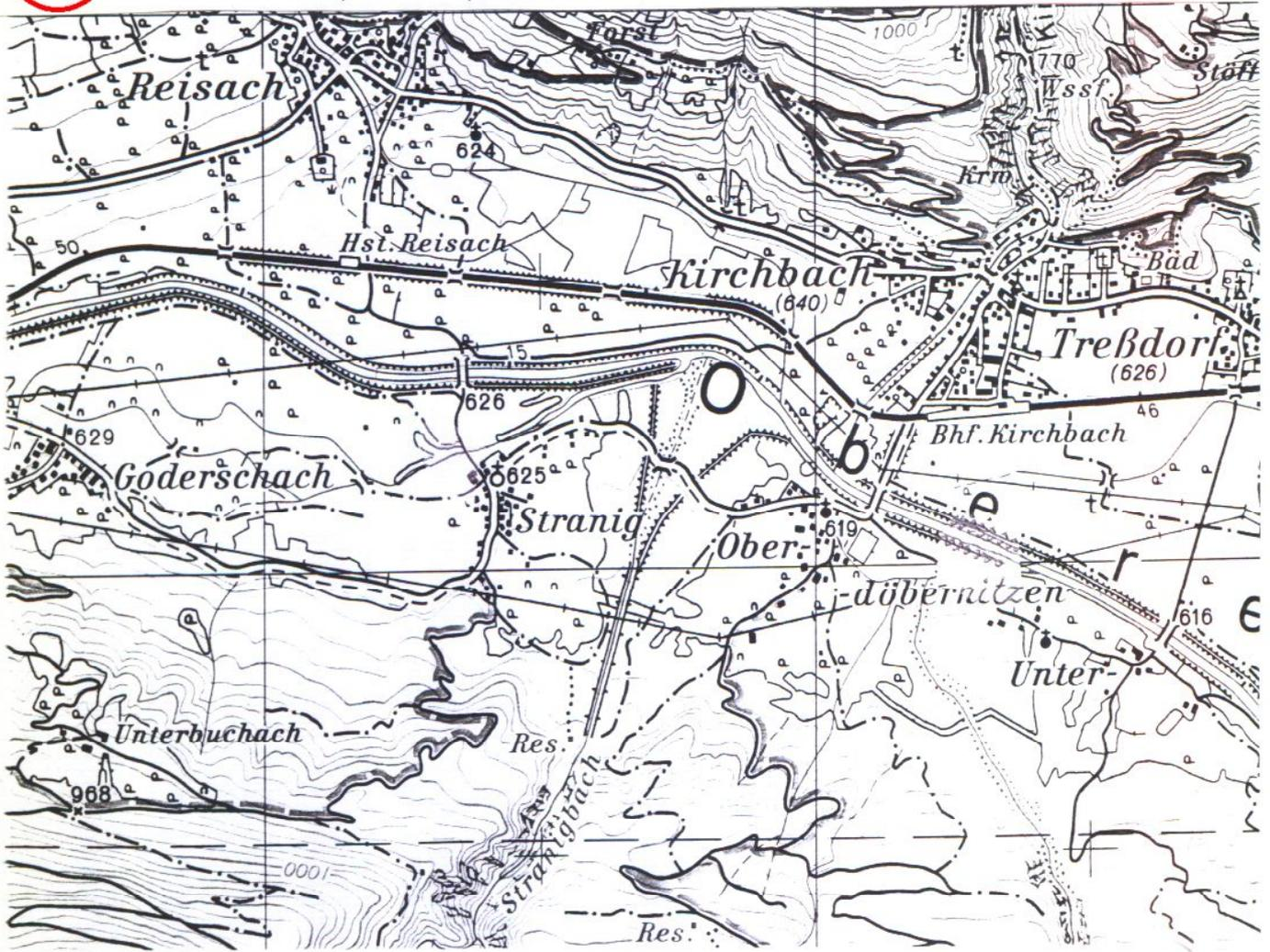
Ölsperre Bodenmühlbach

AWP km 7,94 - 9,1



Ölsperre Goderschacherbach

AWP km 9,13 - 11,95

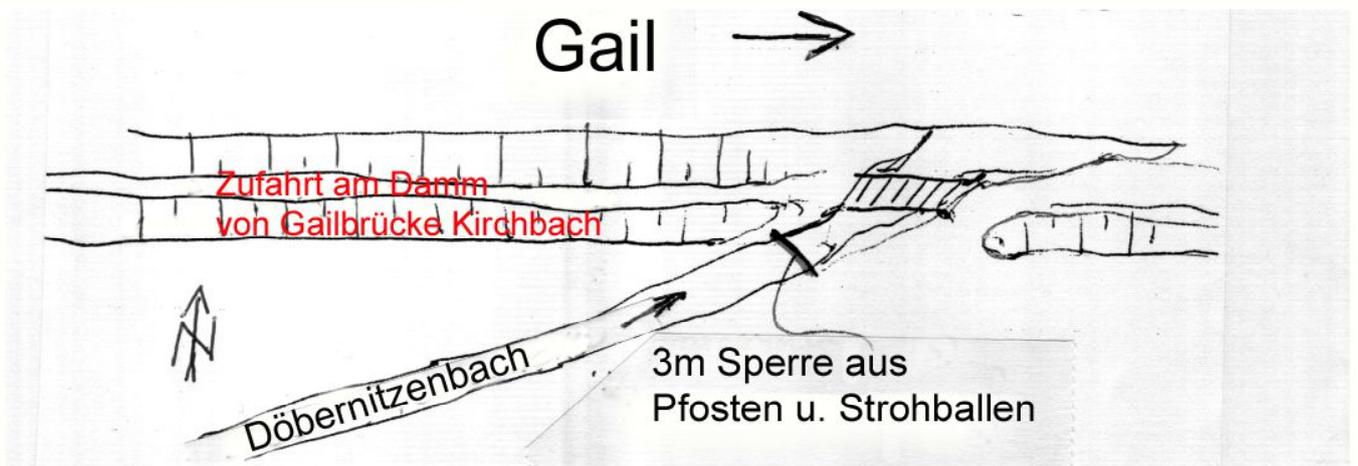
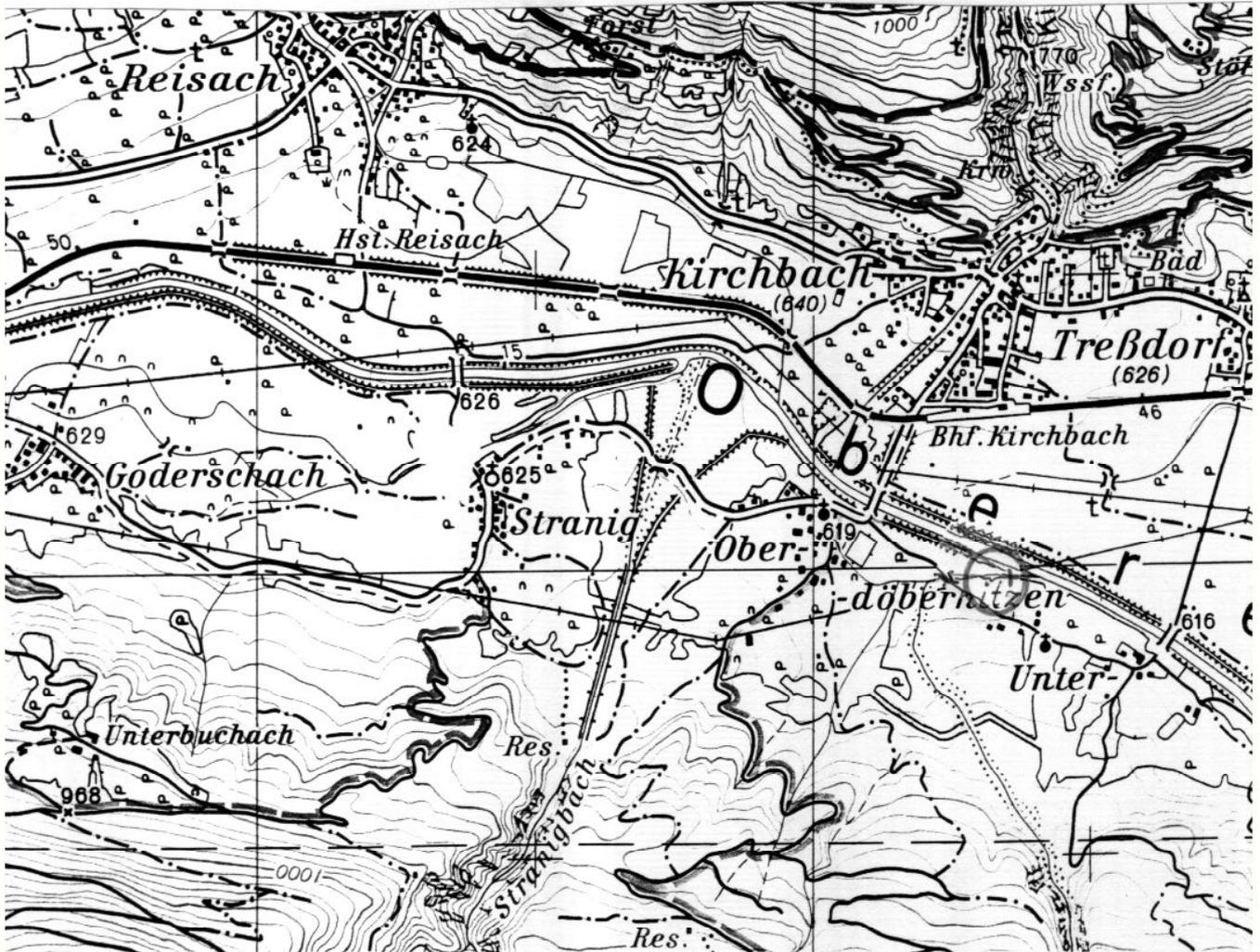


20m Ölsperre

1/8

Ölsperre Döbernitzbach

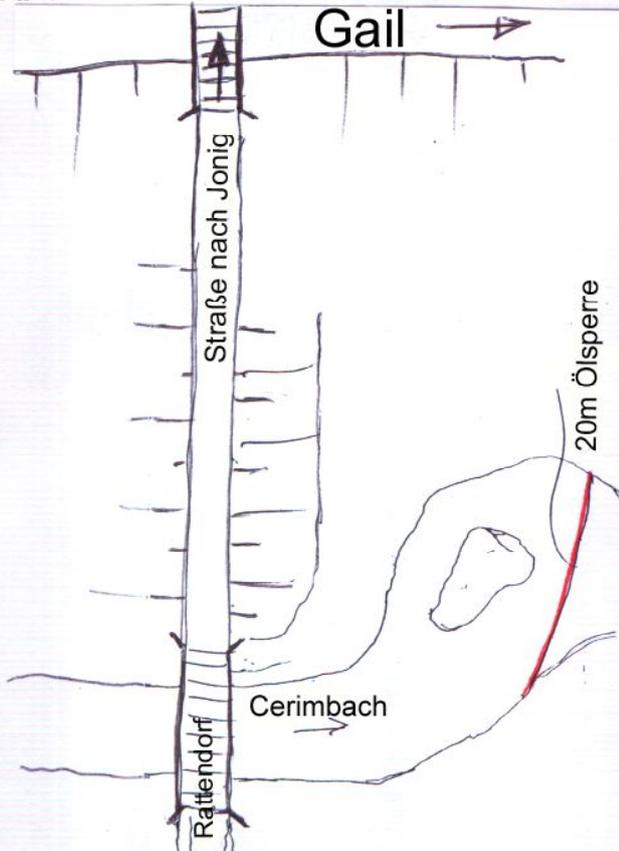
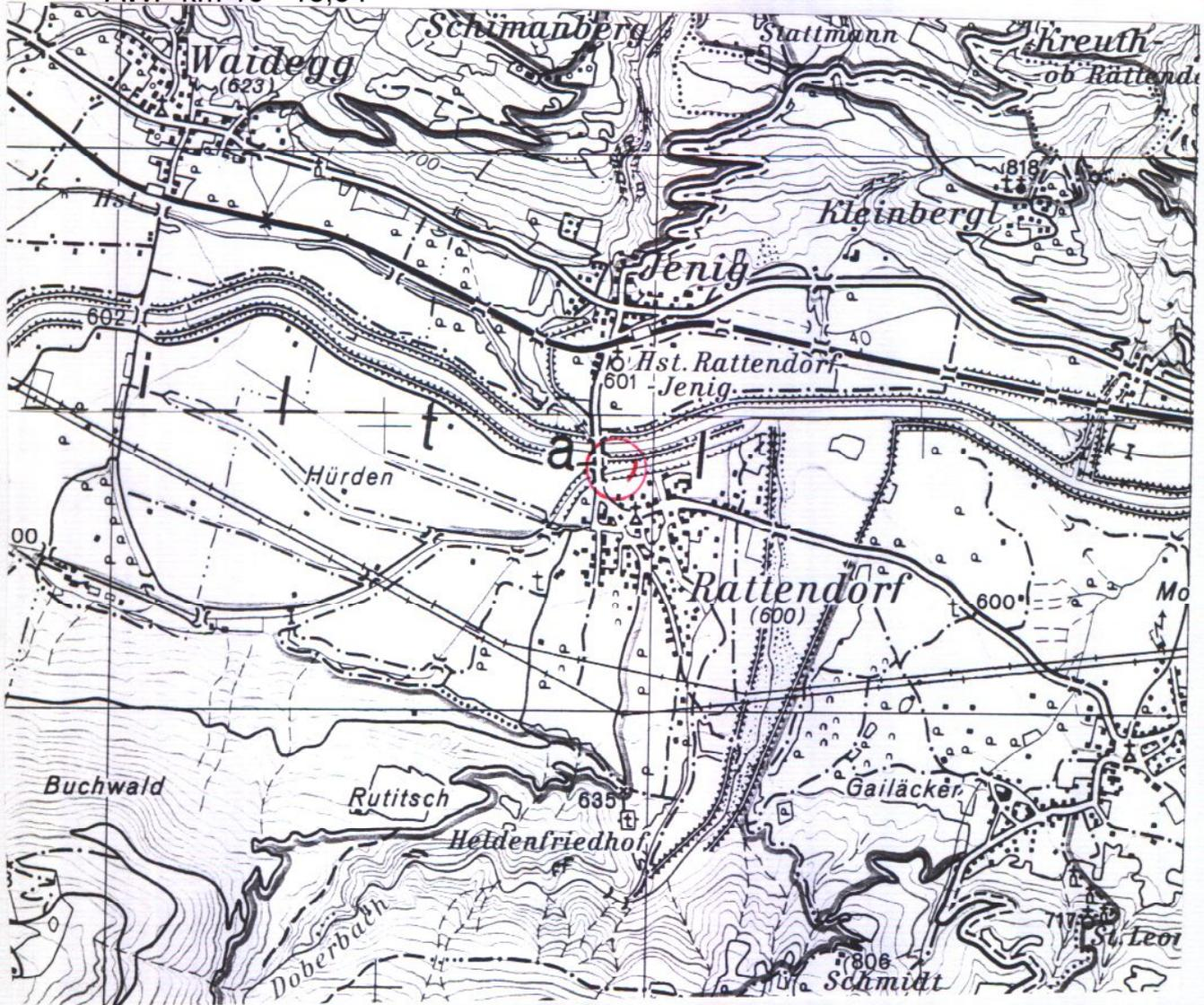
AWP km 13,35 - 13,4



1/9

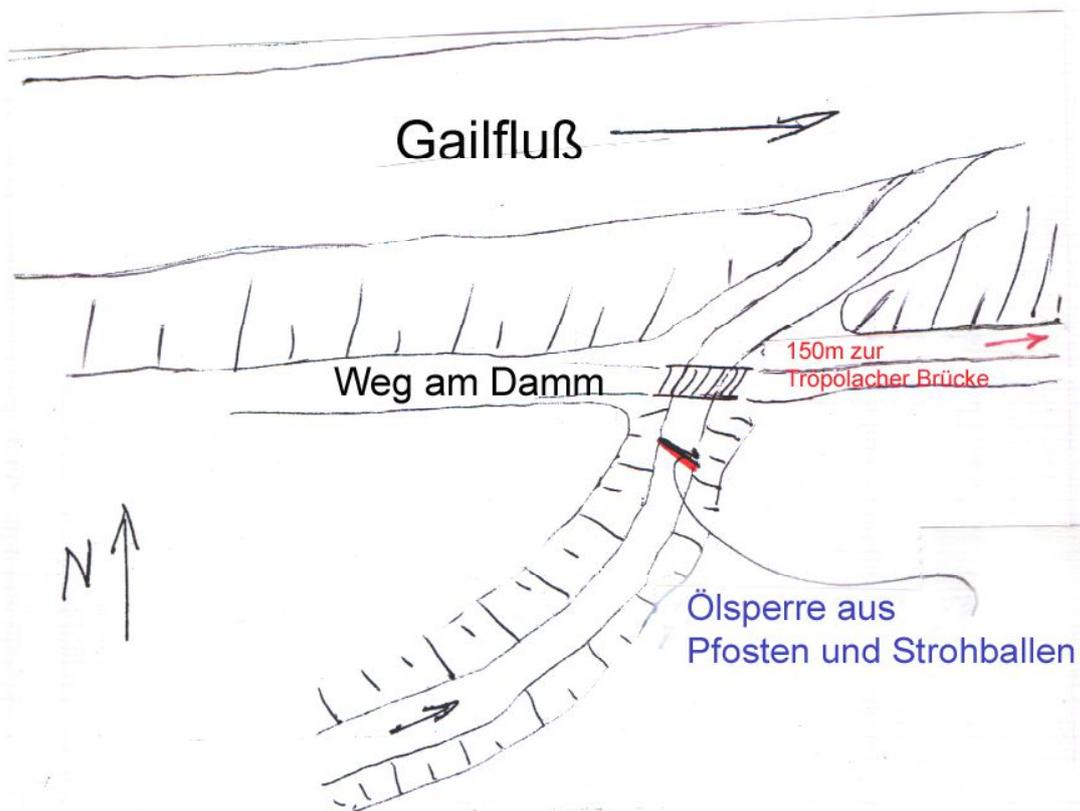
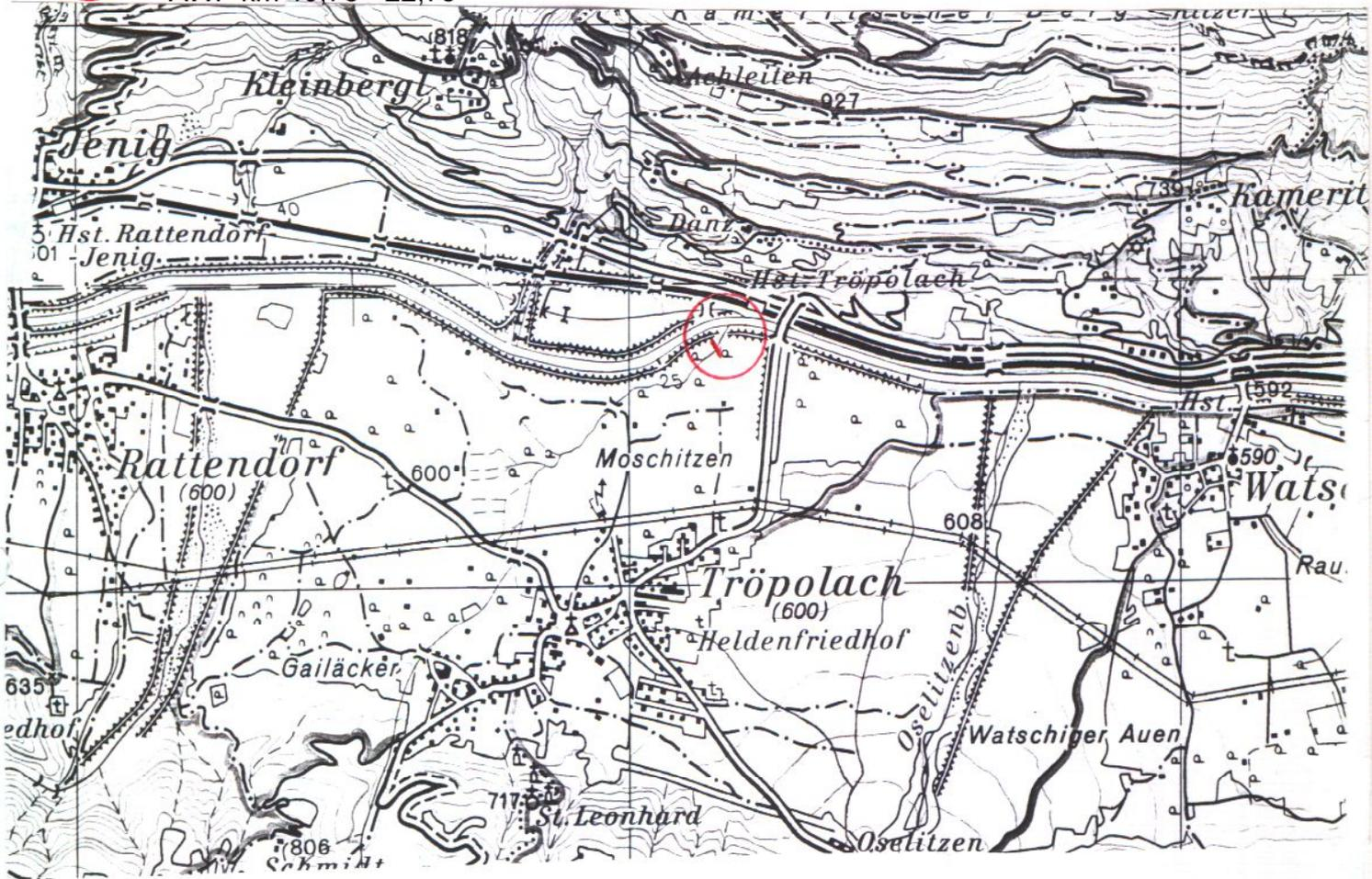
Ölsperre Cerimbach

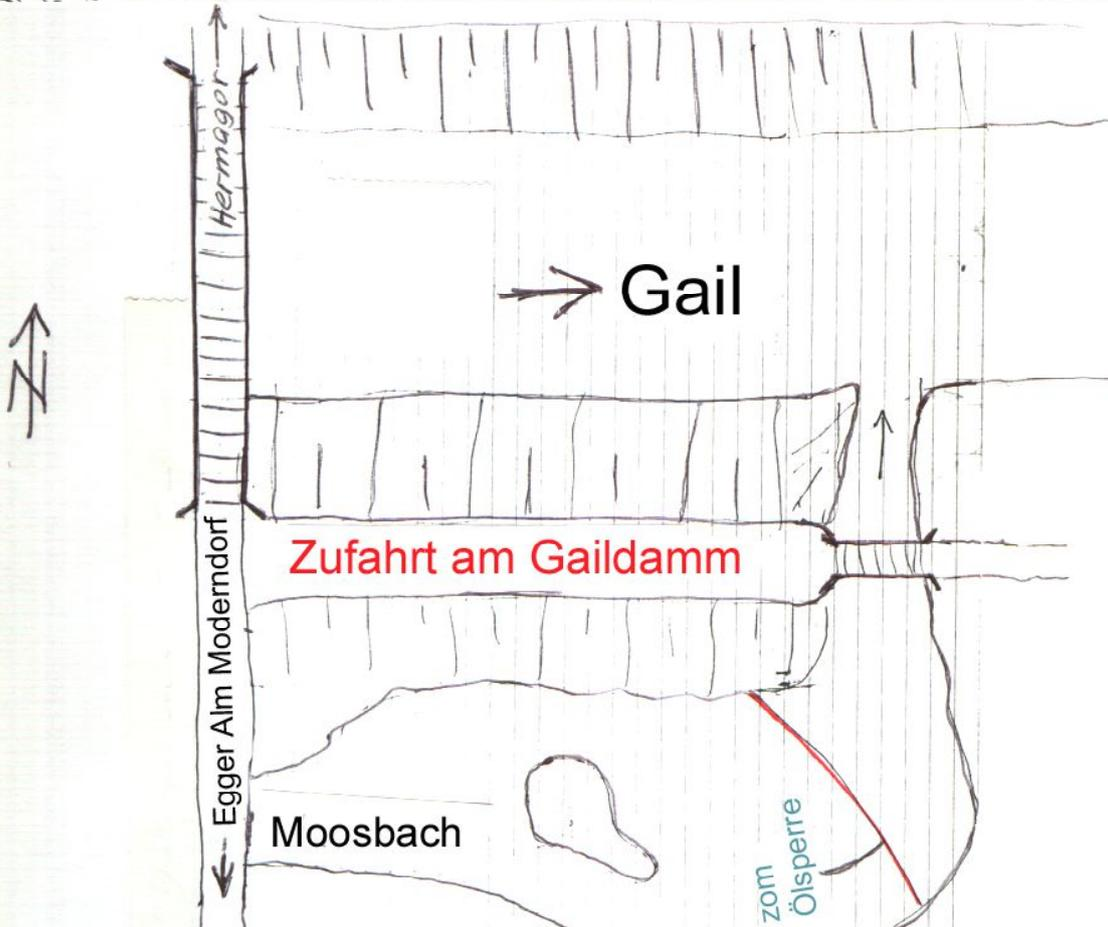
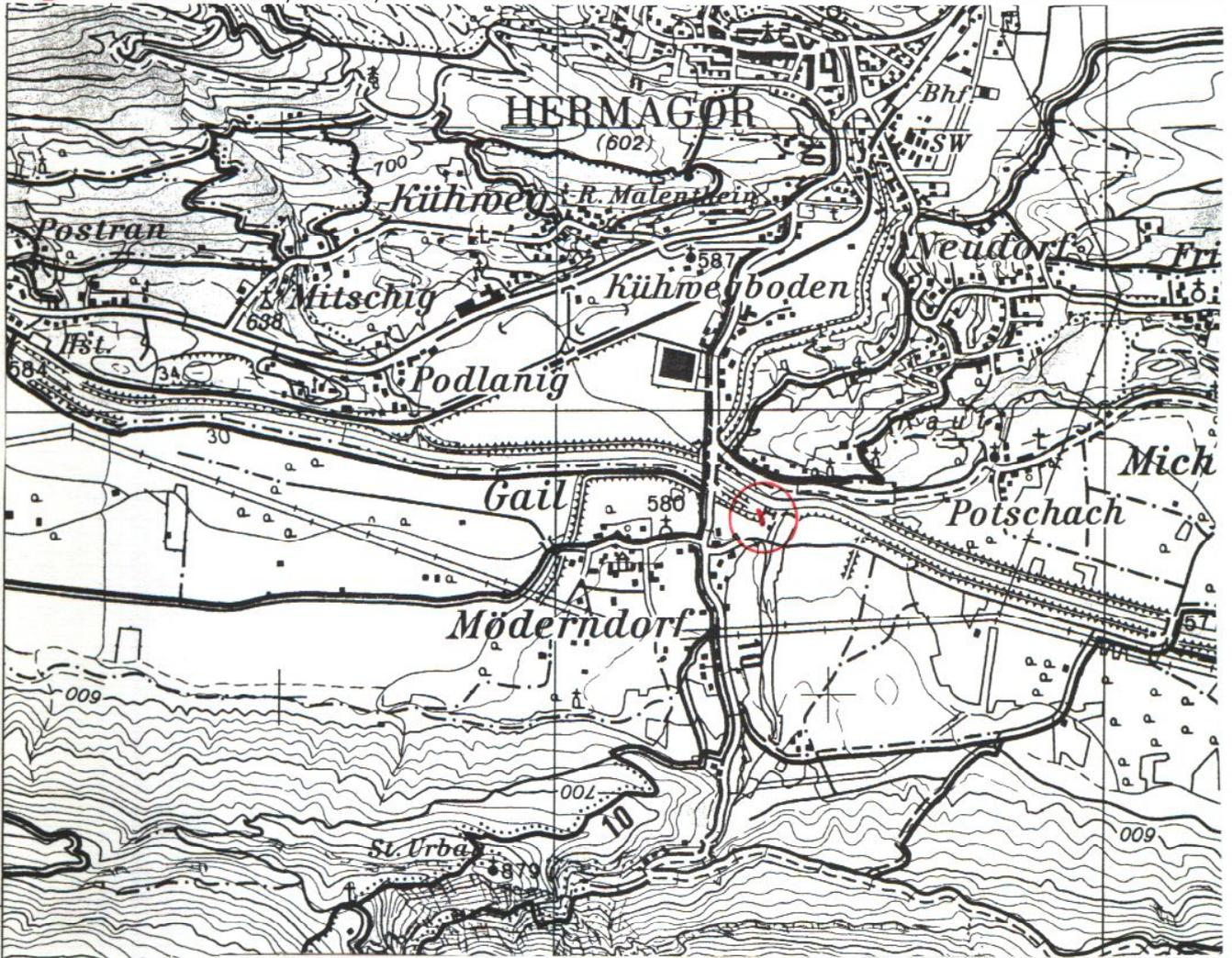
AWP km 16 - 18,84



Olsperrre Tröpolacherbach

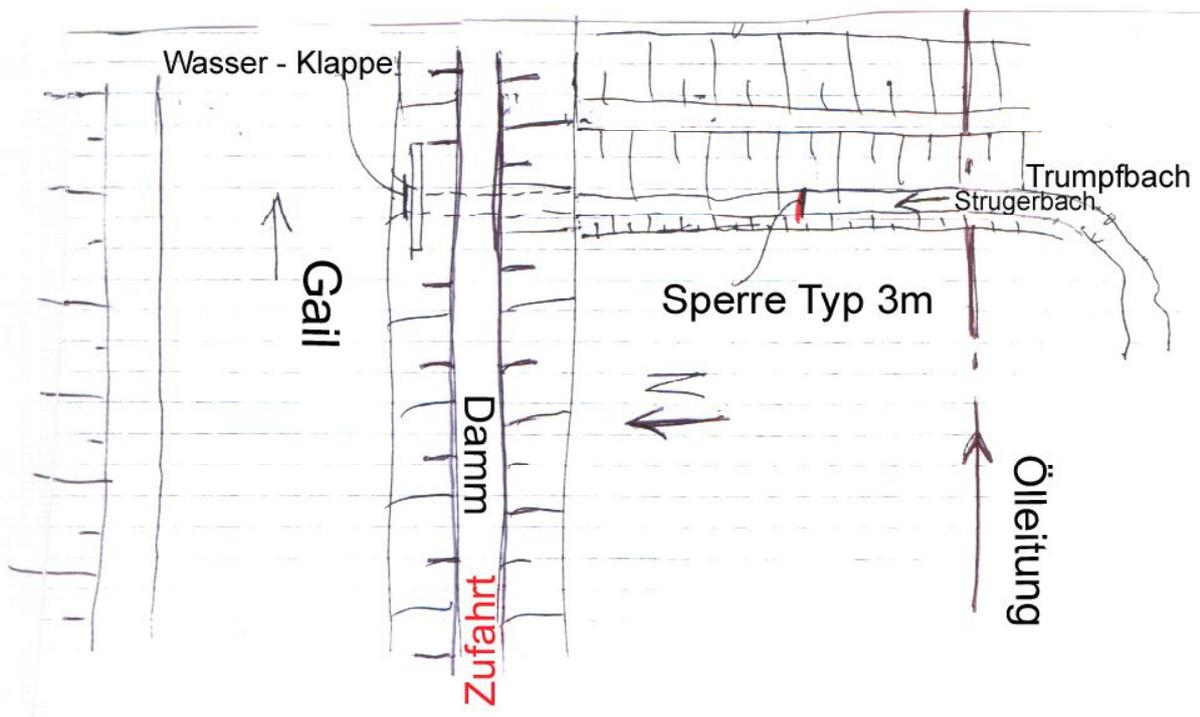
AWP km 19,73 - 22,75



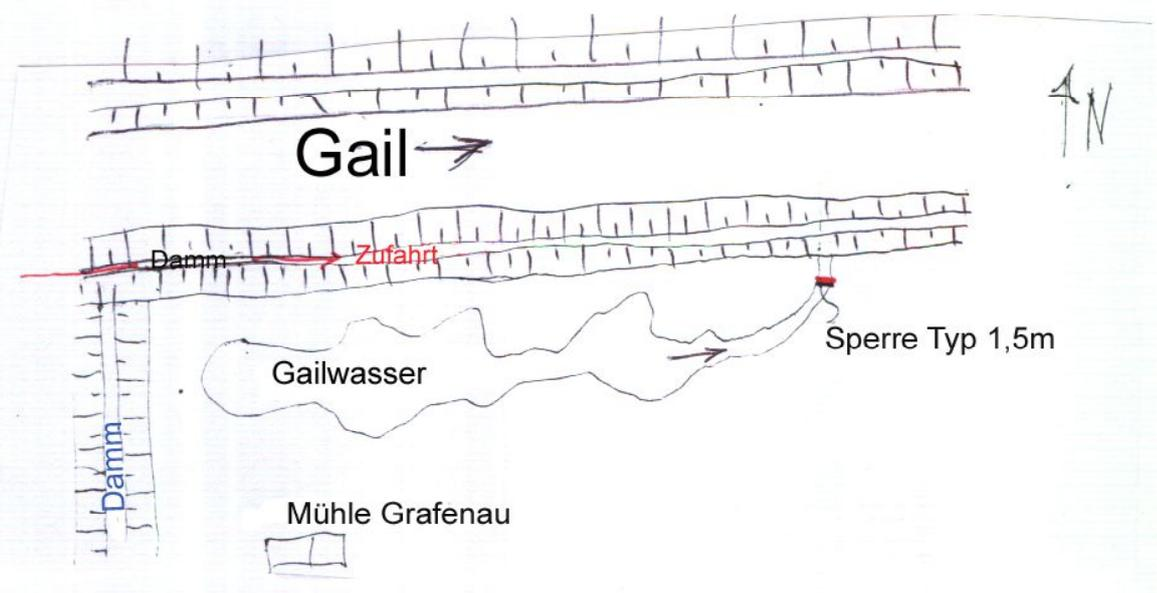
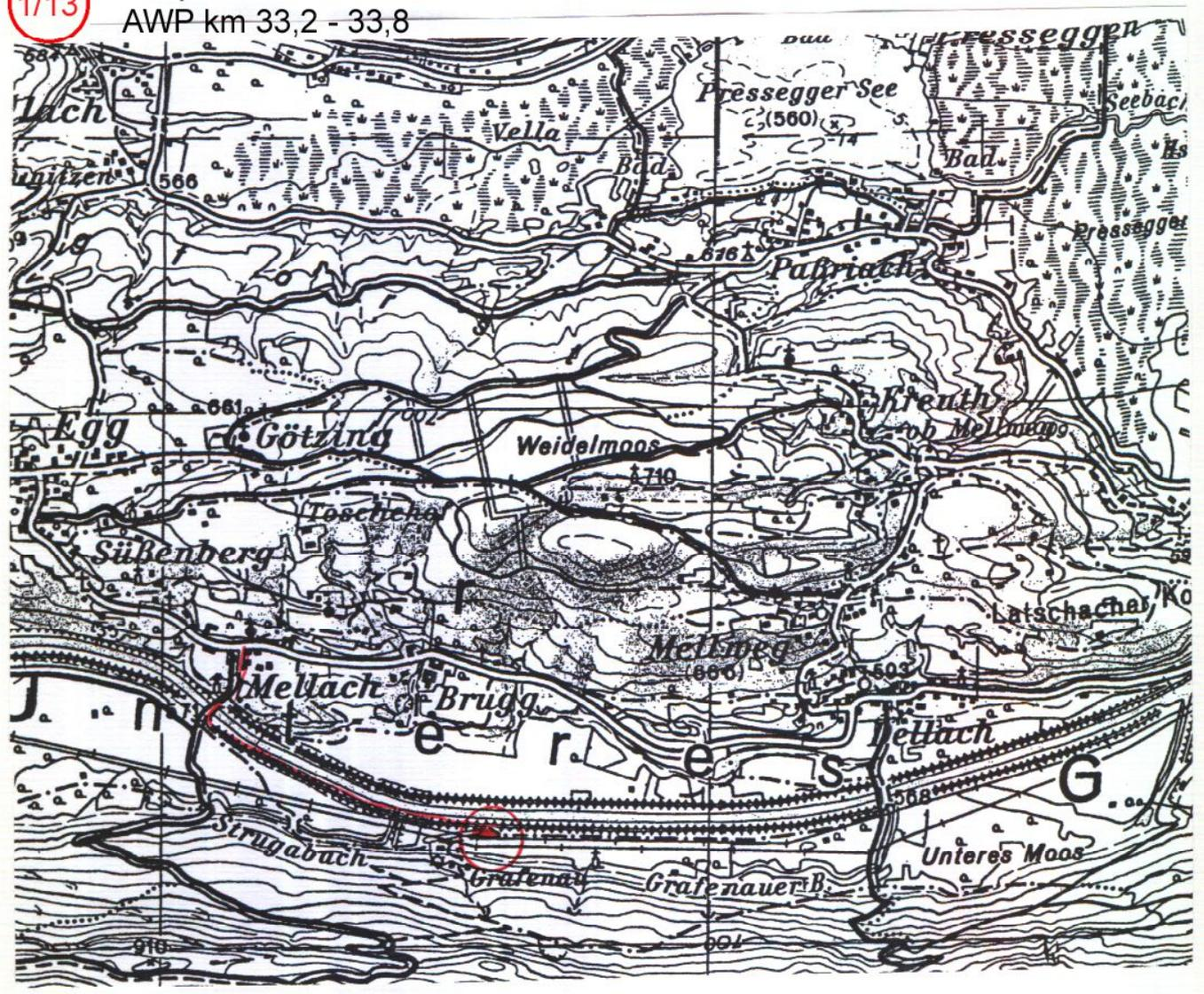


1/12

Olsperre Strugabach
AWP km 29,4 - 33,2

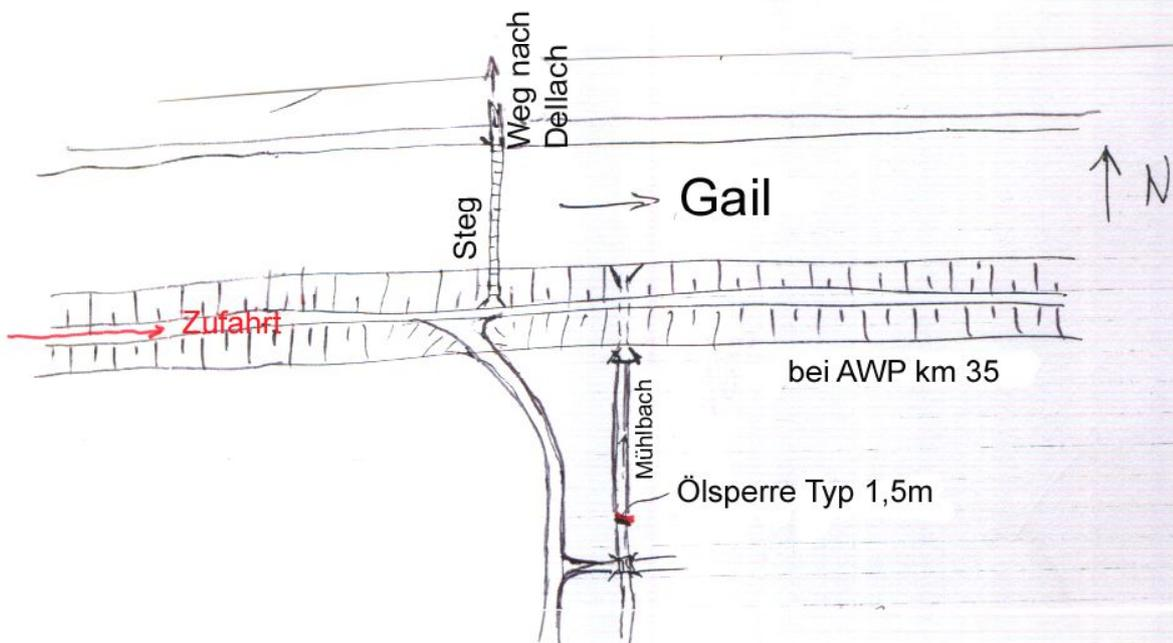
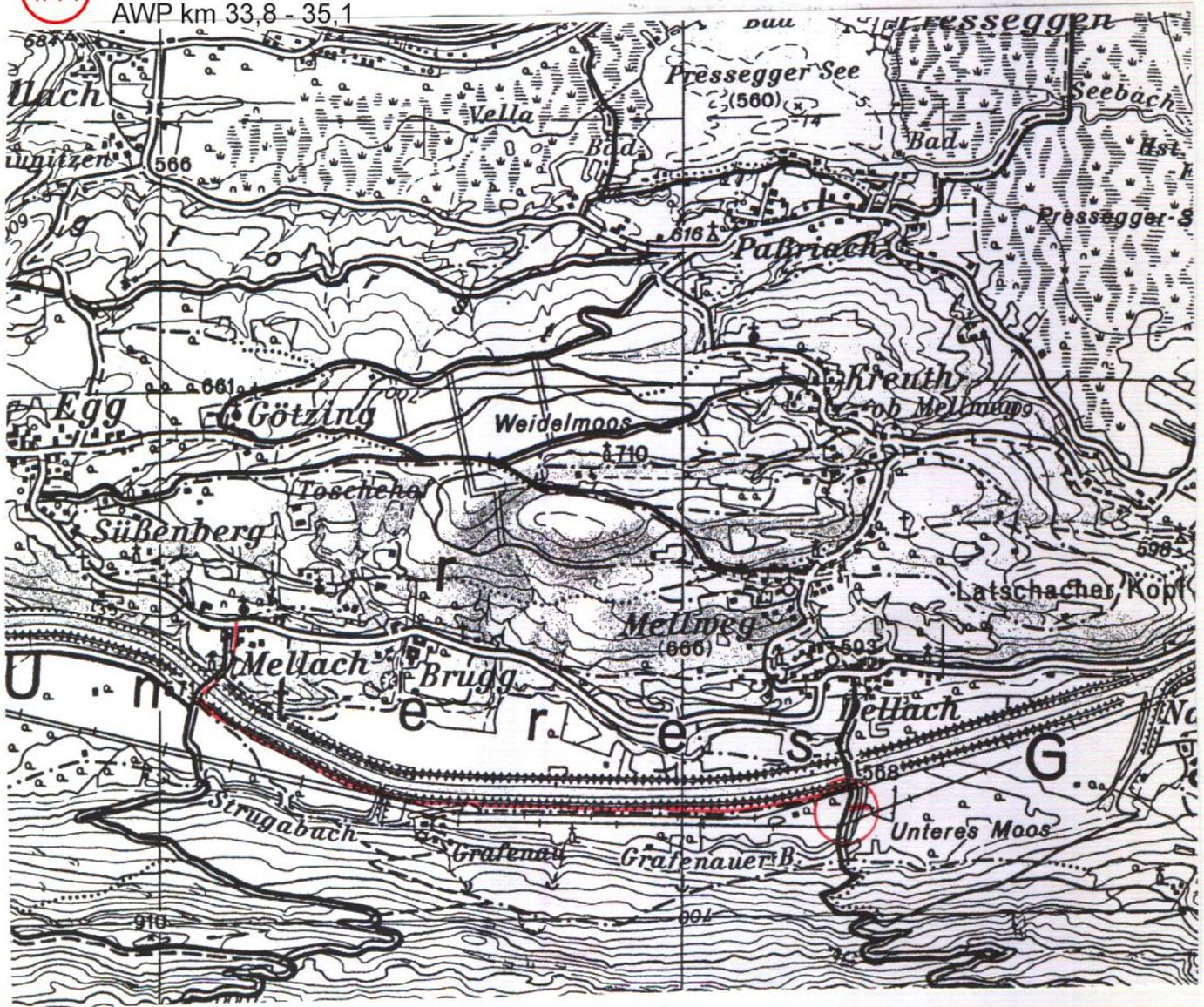


1/13 Olsperre Grafenau
AWP km 33,2 - 33,8



Ölsperre Grafenauerbach

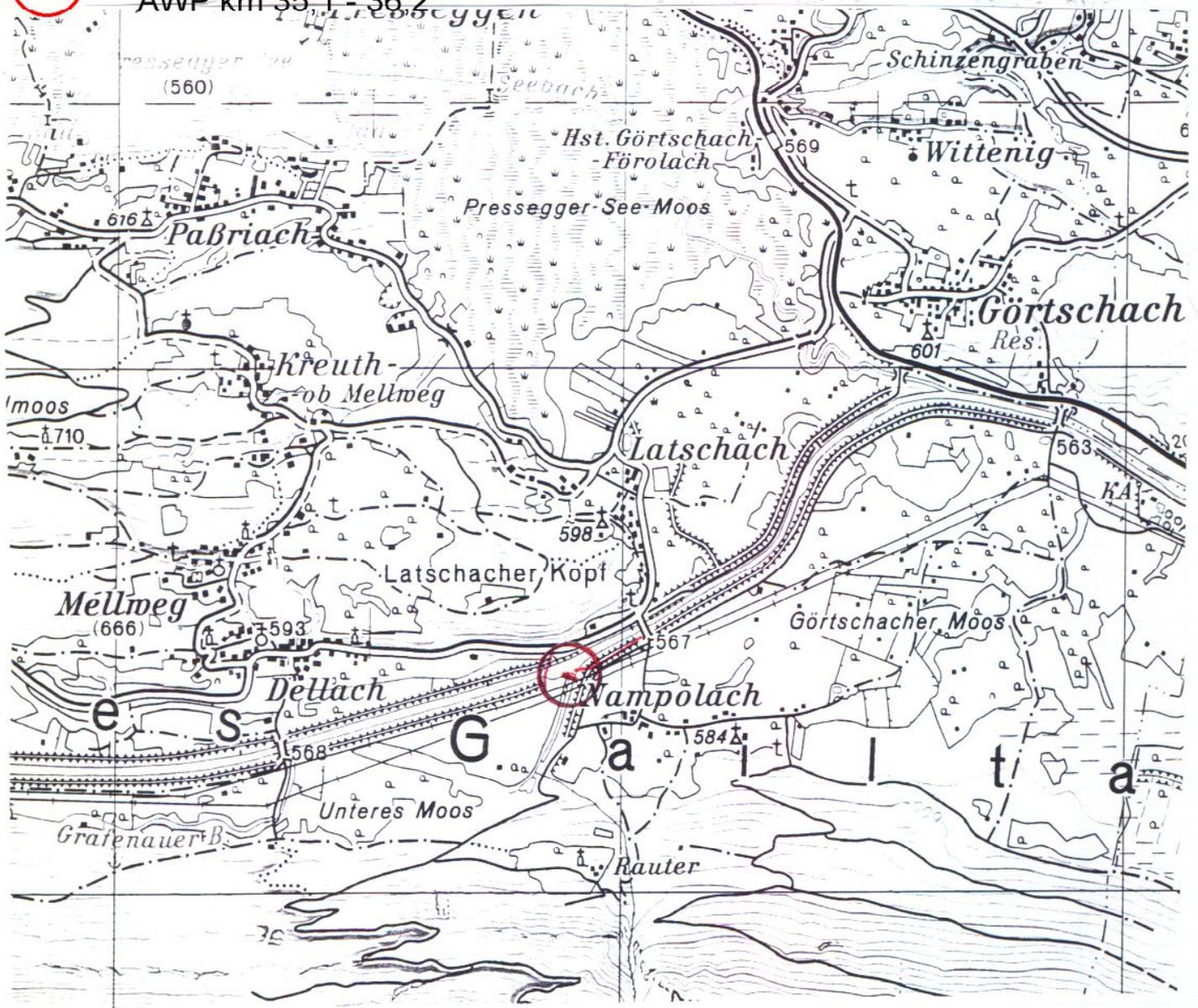
AWP km 33,8 - 35,1



1/15

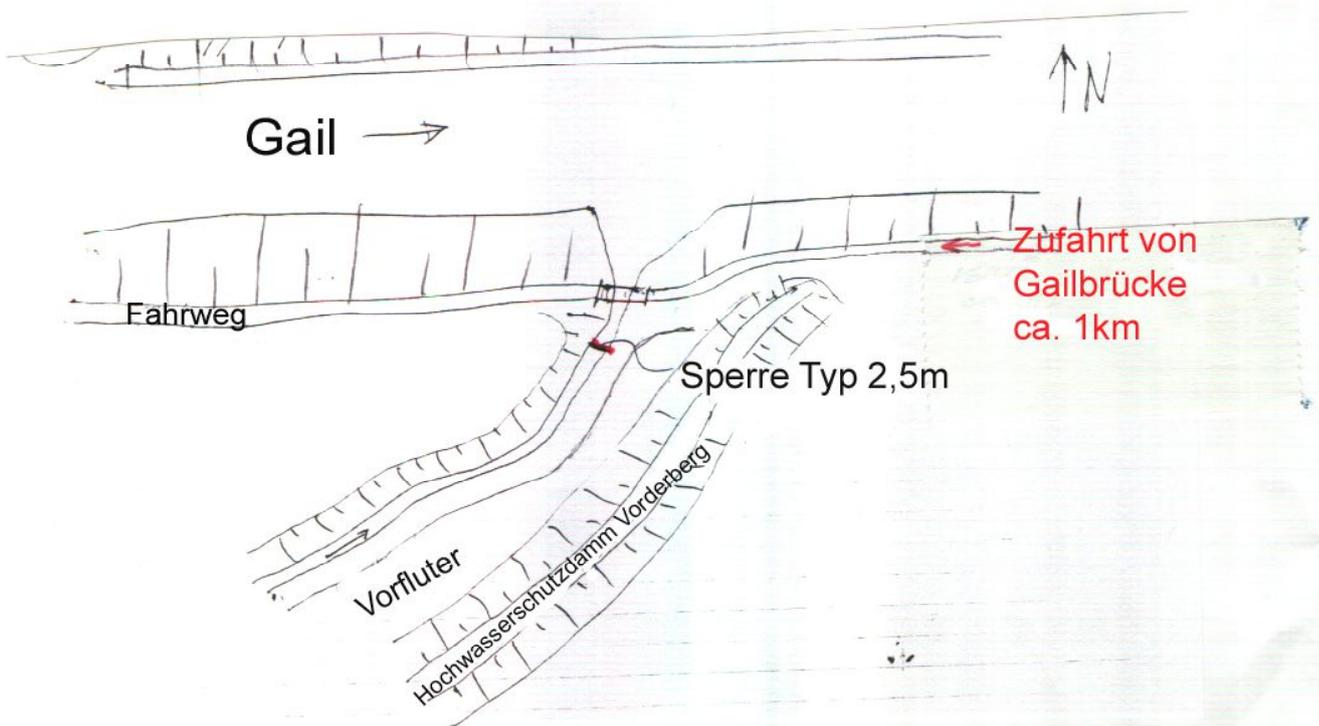
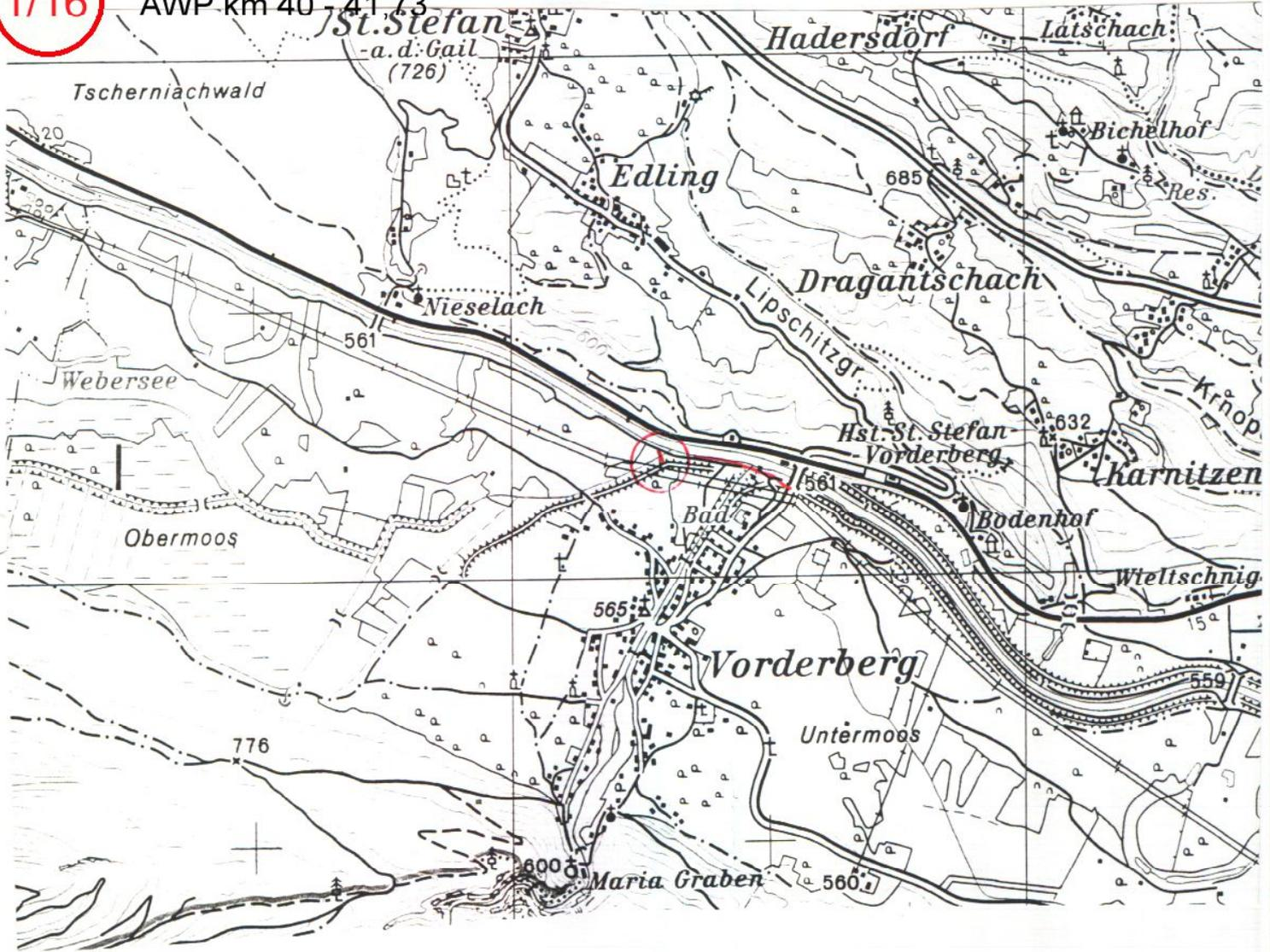
Ölsperre Gailwasser

AWP km 35.1 - 36.2



Ölsperre - Vorfluter Vorderberger Moos

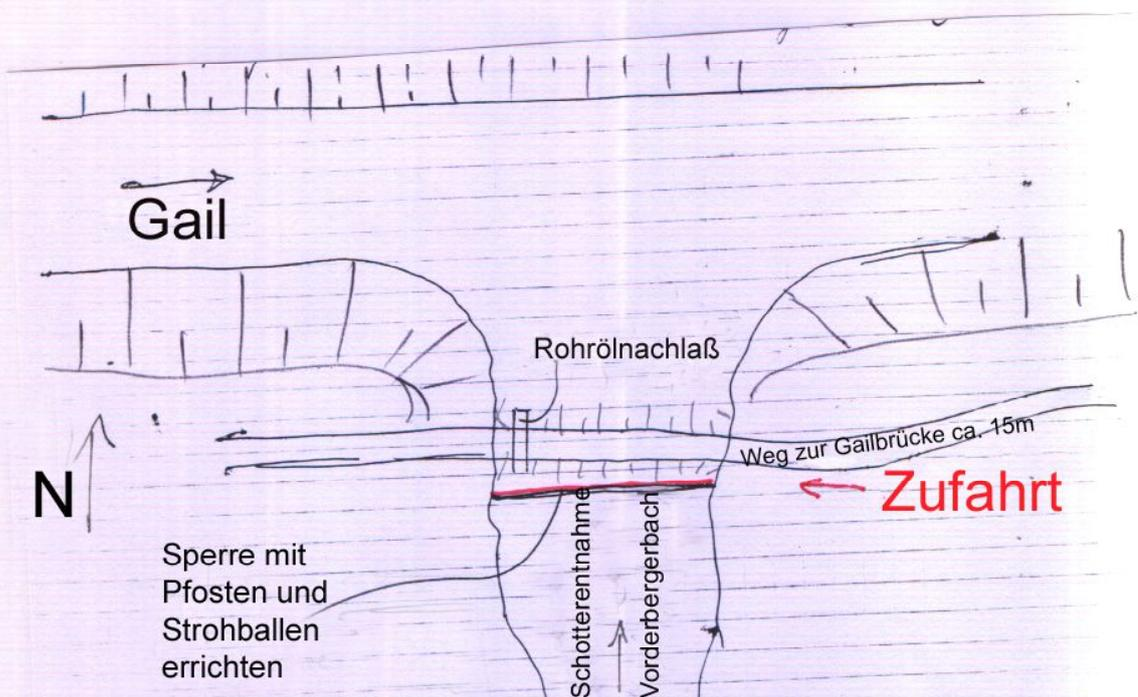
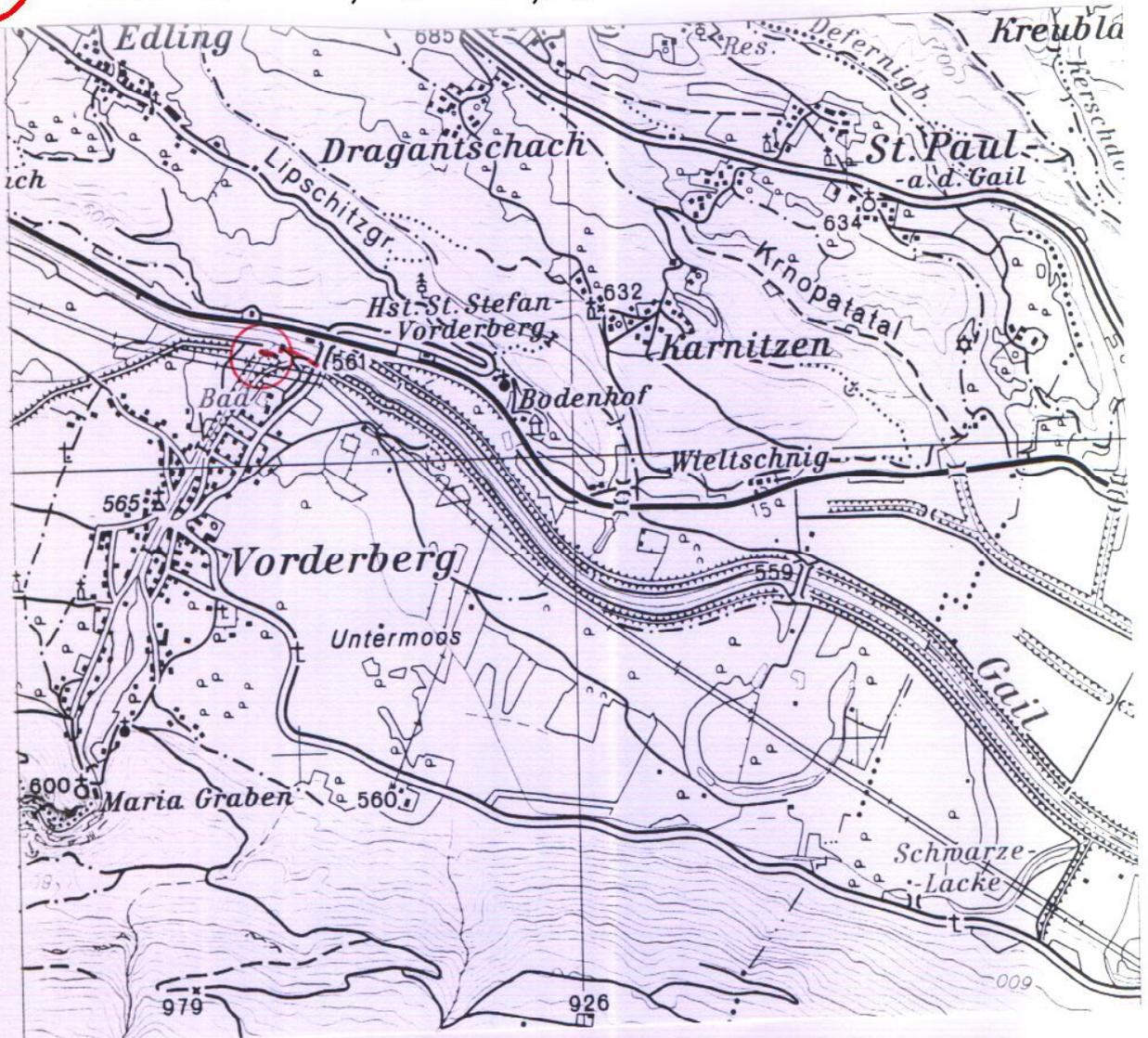
AWP km 40 - 41,73



1/17

Ölsperre Vorderbergerbach


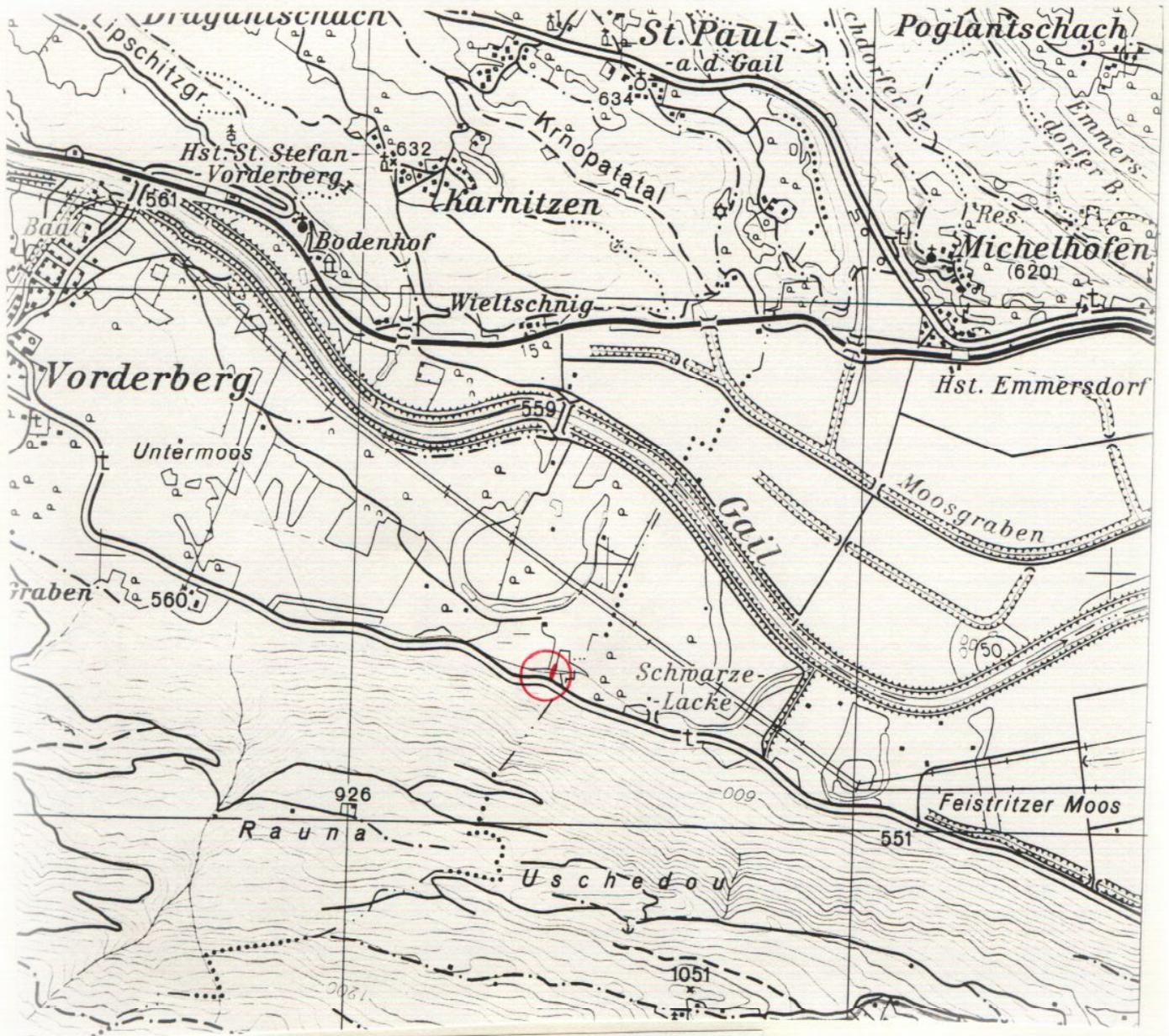
AWP km 41,73 - 42,03



2/1

Ölsperre Schwarzelacke

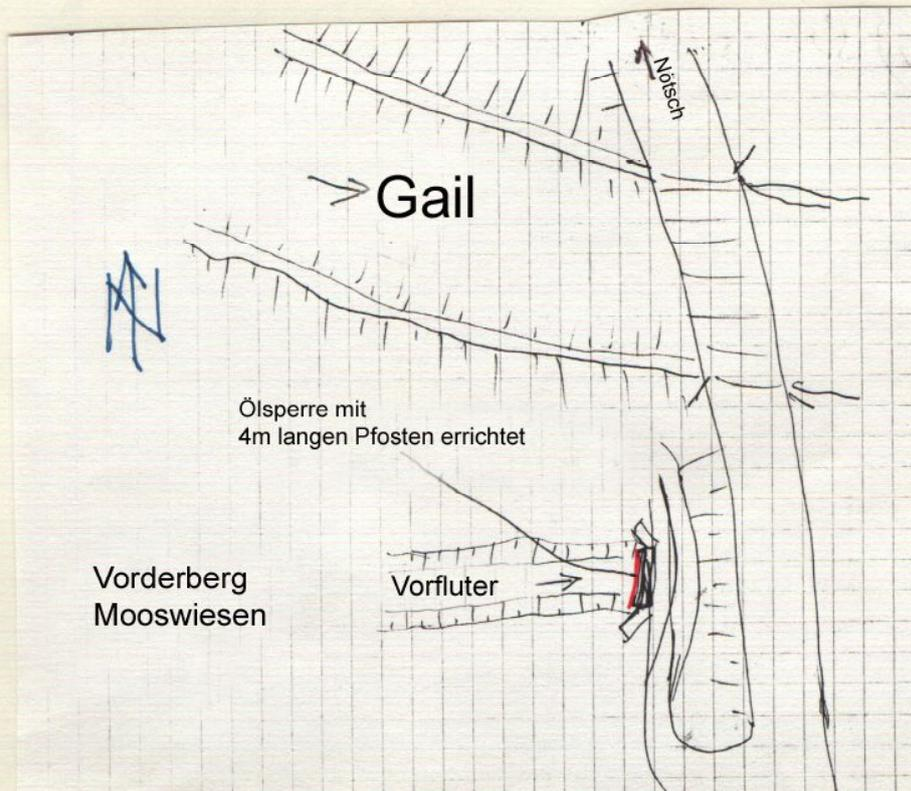
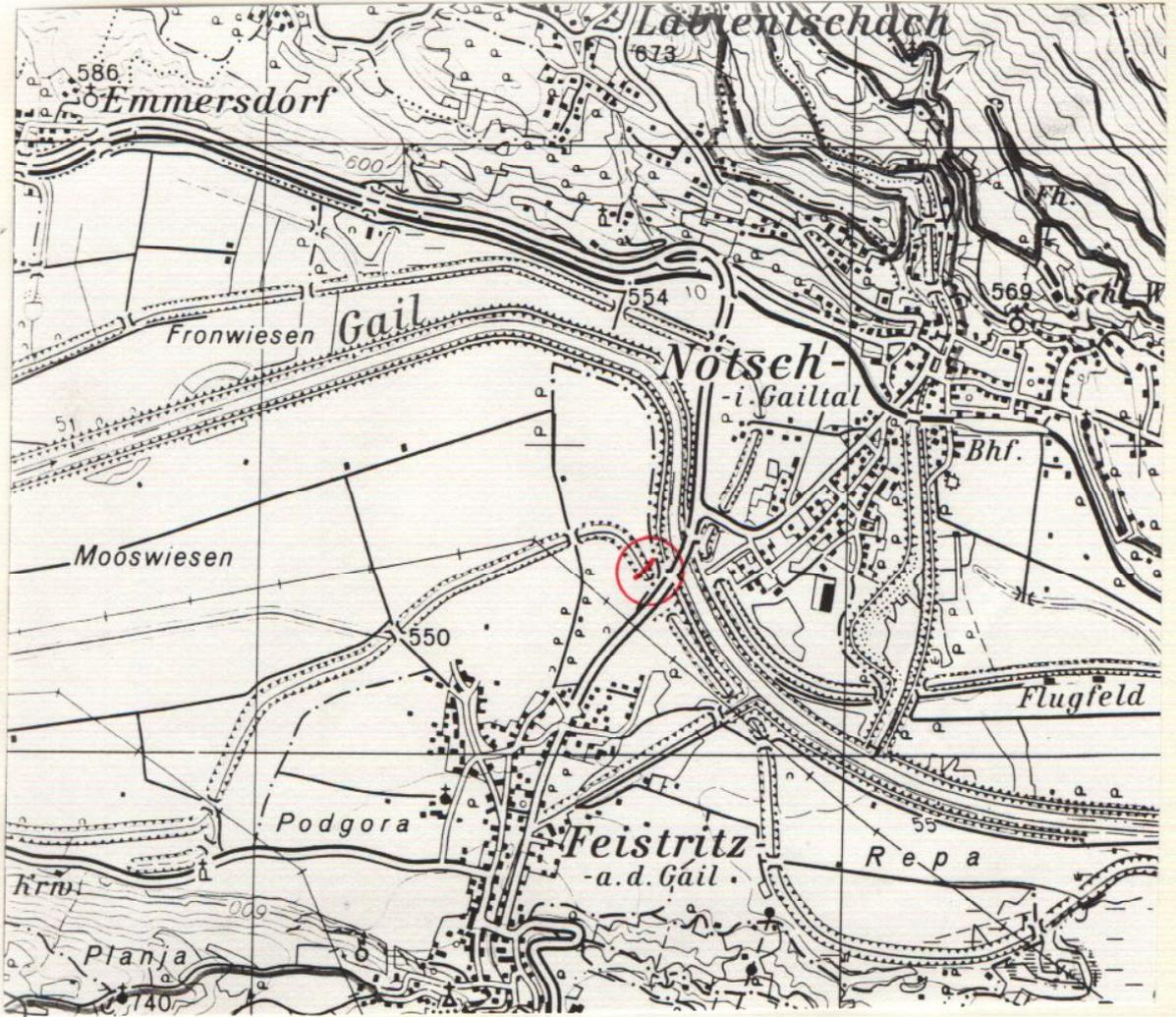
AWP km 43 - 45,5



2/2

Ölsperre Vorfluter Mooswiesen

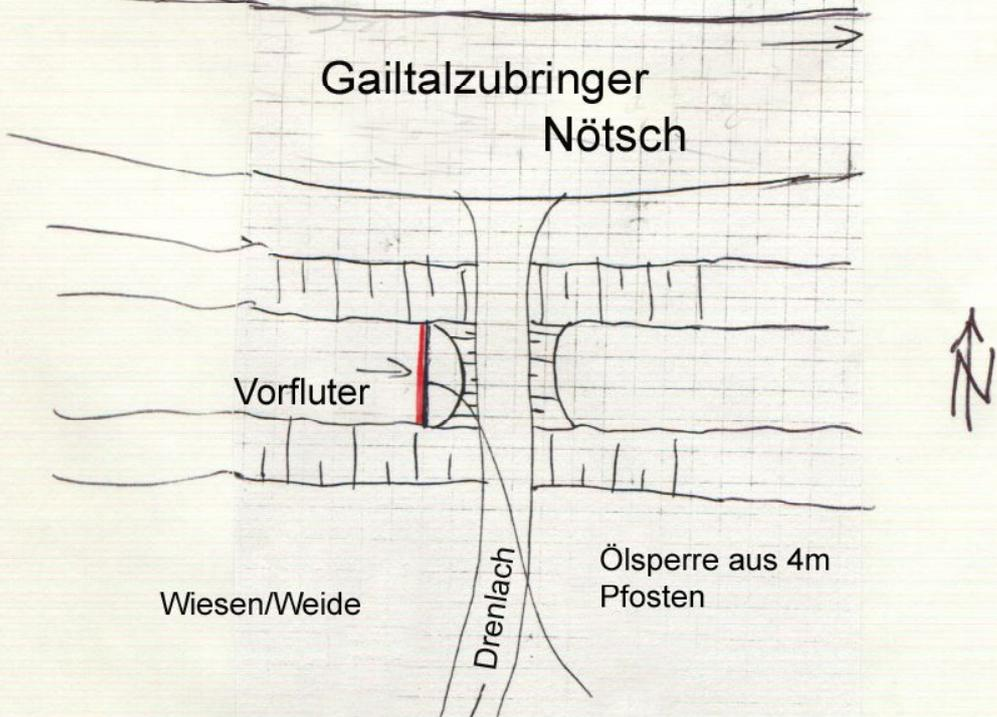
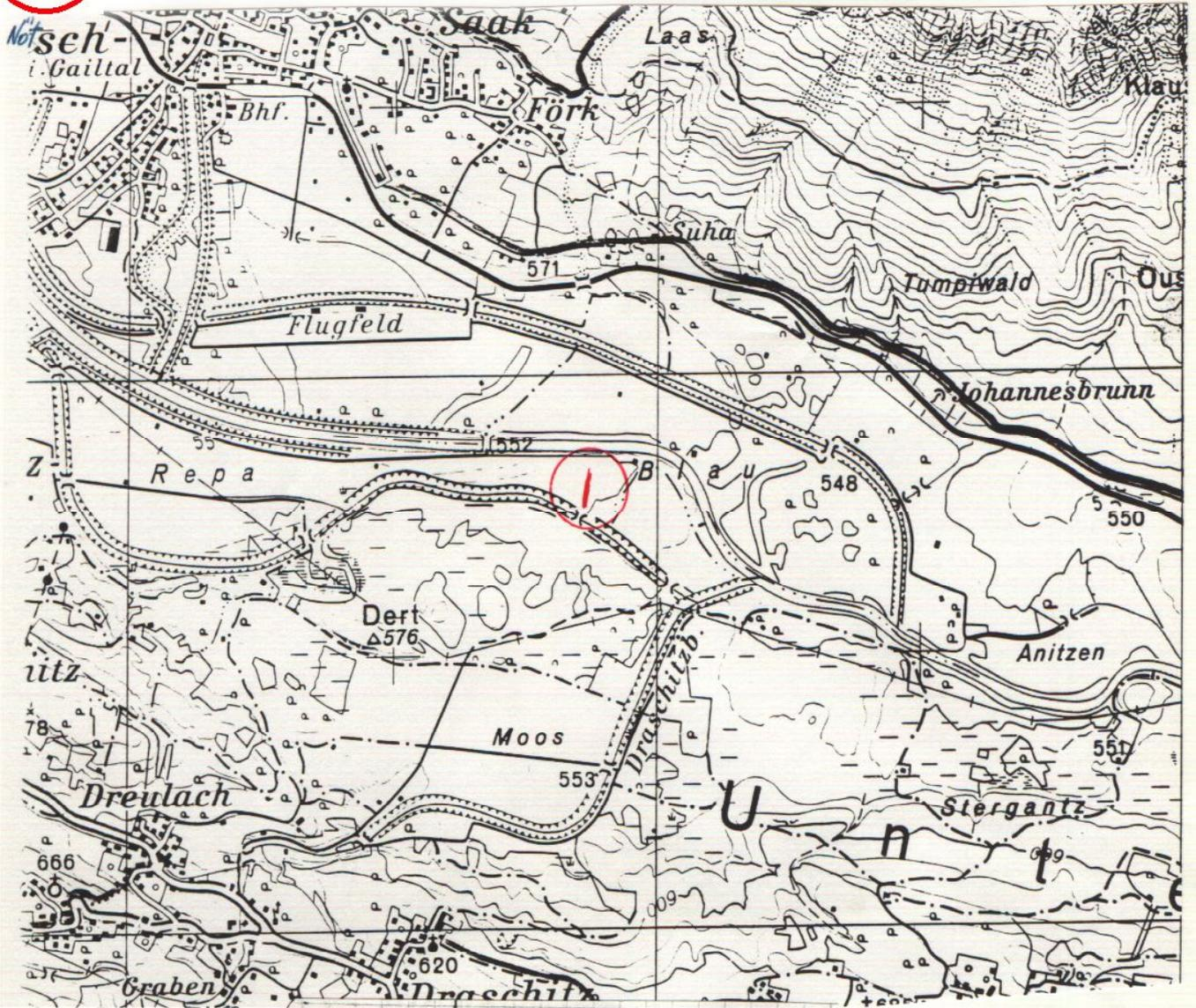
AWP km 45,43 - 48,7



2/3

Ölsperre Vorfluter Mooswiesen

AWP km 49,9 - 51



Gailtalzubringer
Nötsch

Vorfluter

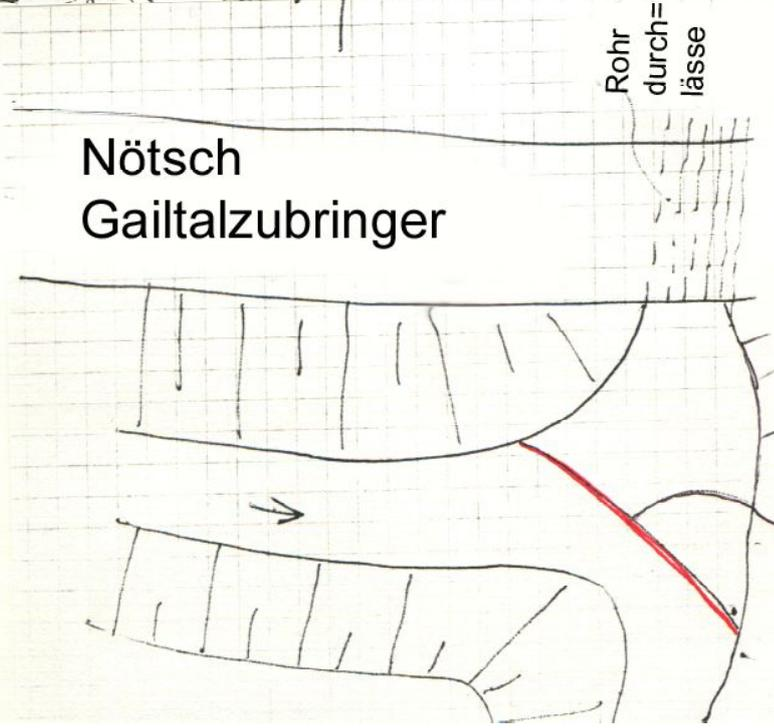
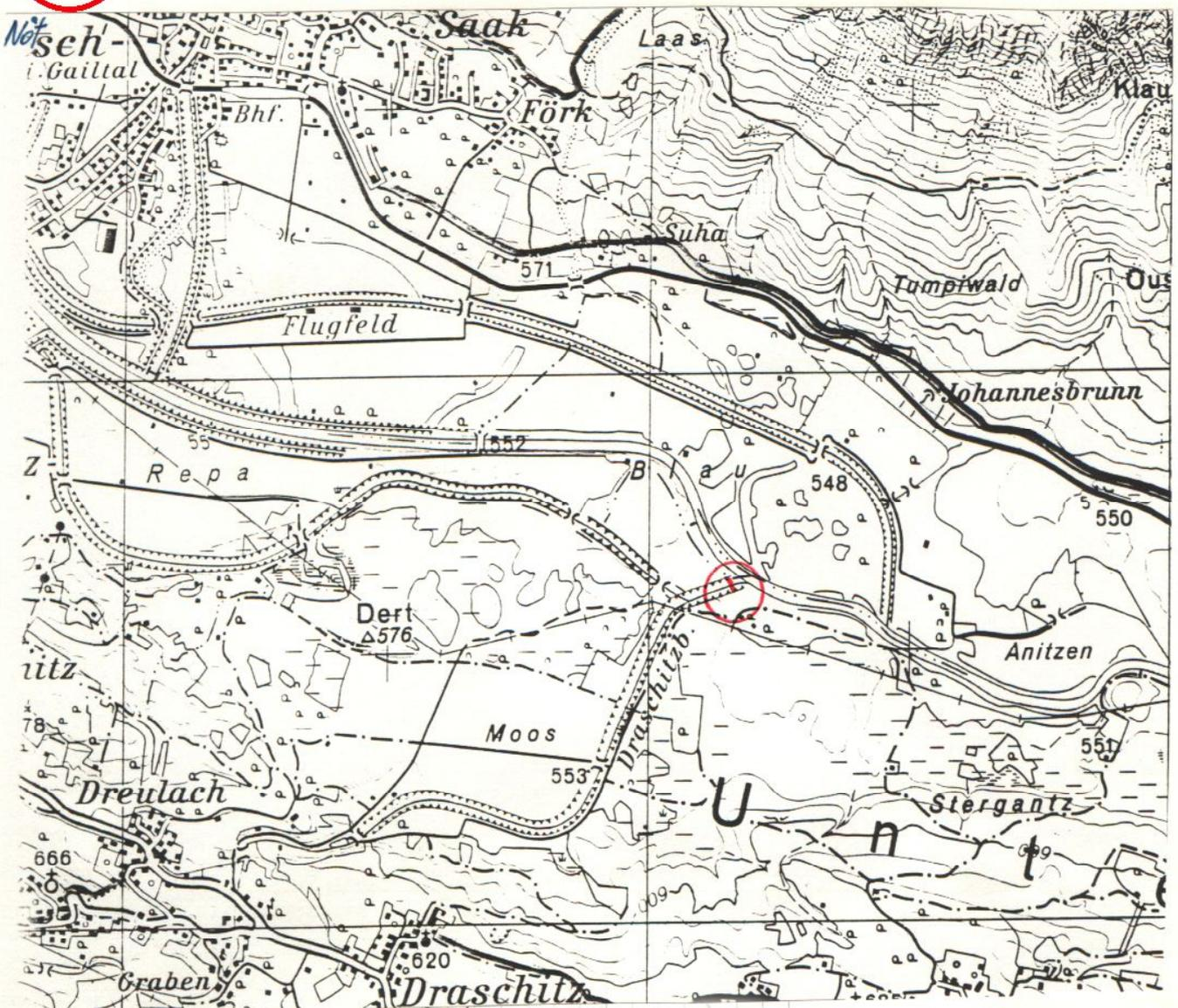
Wiesen/Weide

Dreulach

Ölsperre aus 4m
Pfosten

2/4

Ölsperre Draschschitzbach AWP km 51,000 - 51,970



Rohr durch = lasse

Nötsch
Gailtalzubringer



20m
Ölsperre

